

## <u>Purpose</u>

The purpose of this document is to create a visual reference which fans of the Peavine can use to locate places and items along the Peavine, and preserve the legacy of this portion of the Norfolk and Western Railway.

## Disclaimer

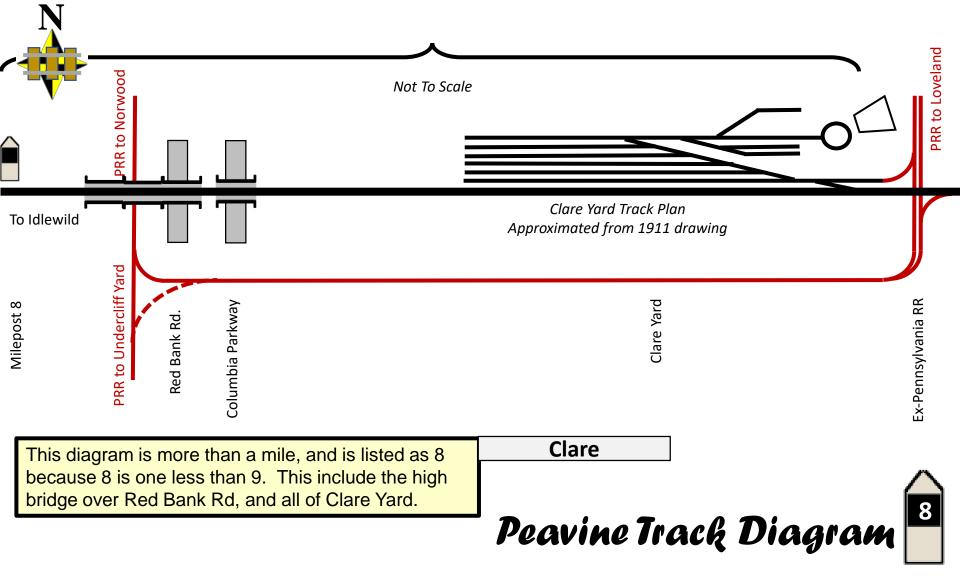
This document was put together with a combination of Google Maps, reference material, contributions of other railfans and first hand observation. There will be mistakes. Feel free to provide feedback to ensure the most accurate documentation possible.

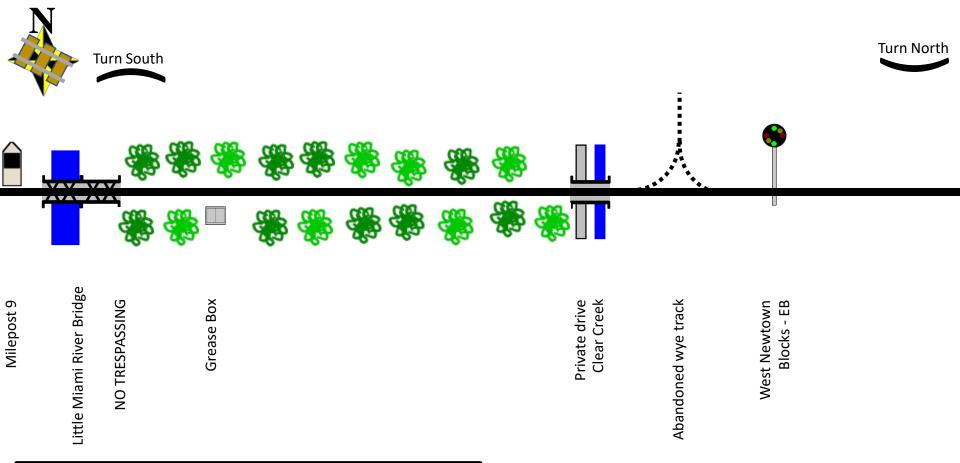
## Primary Sources

- Google Maps
- 1987 N&W Inspection Trip pdf
- Jeff's Woods Complete Signal List
- First Hand Observation

## Reading This Document

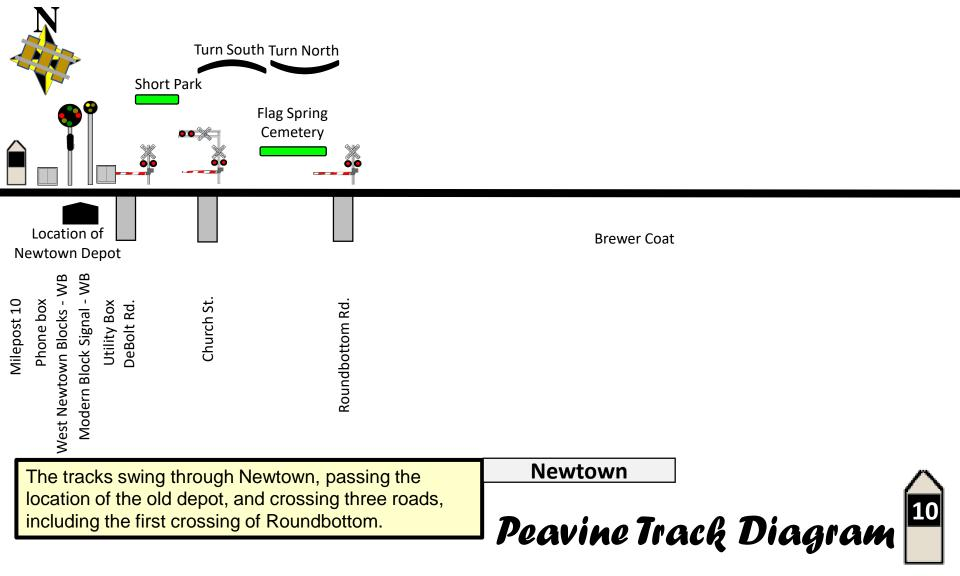
There is a slide for each mile of the Peavine. The mainline is depicted as a straight line moving west (left) to east (right). Different symbols are used to depict features a long the line. A legend for the symbols is on the last page.

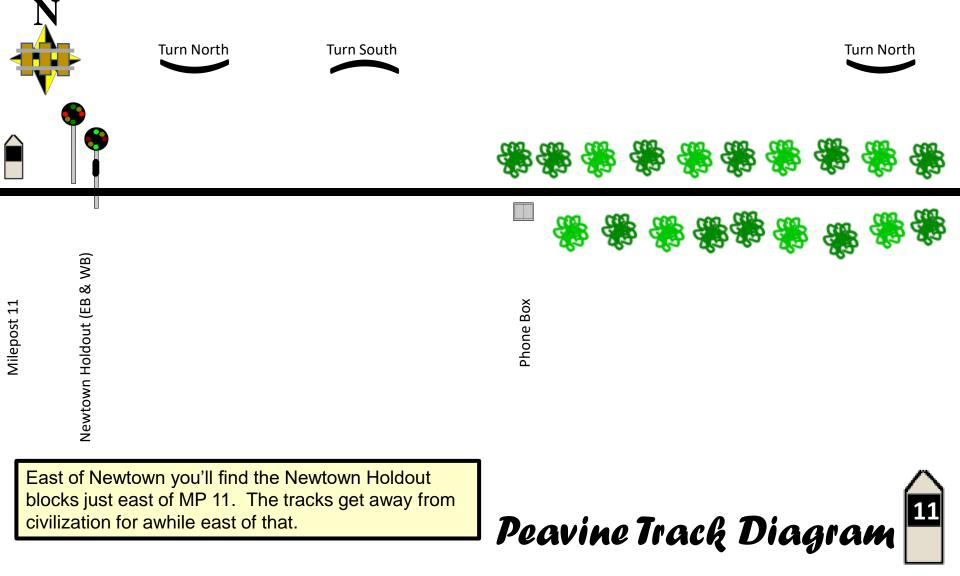


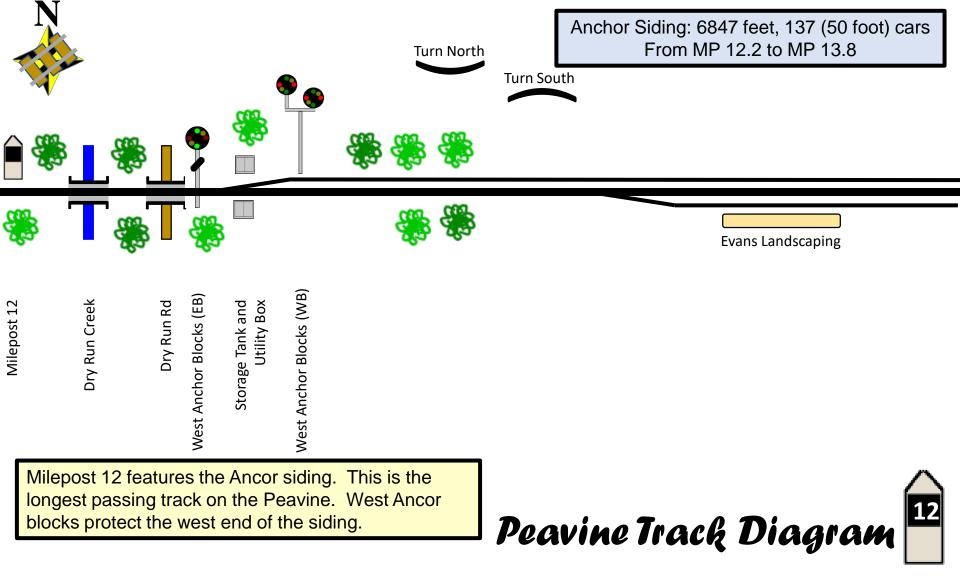


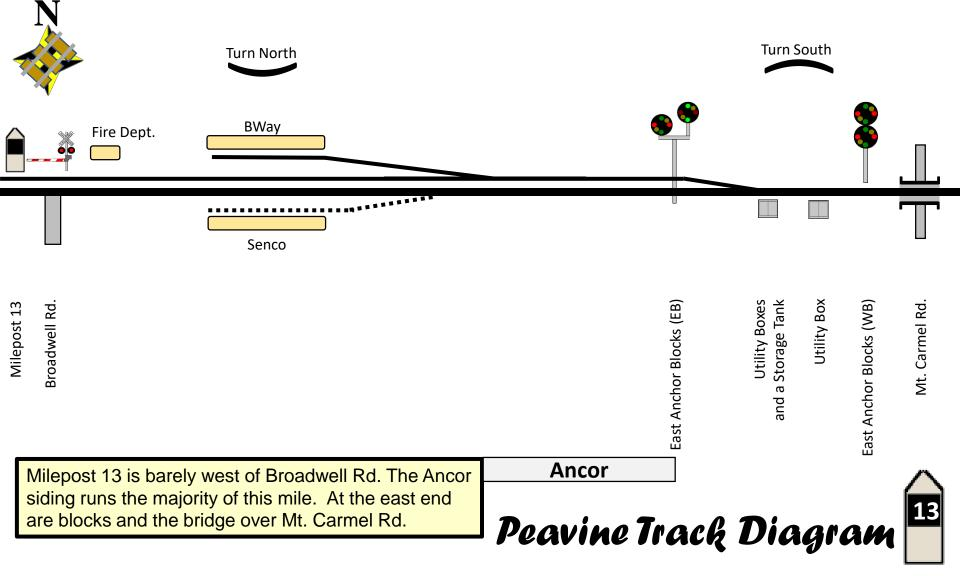
Milepost 9 is the start of the Peavine. The line immediately crosses the Little Miami River. On the way to Newtown, the line crosses Clear Creek before passing the old wye track.

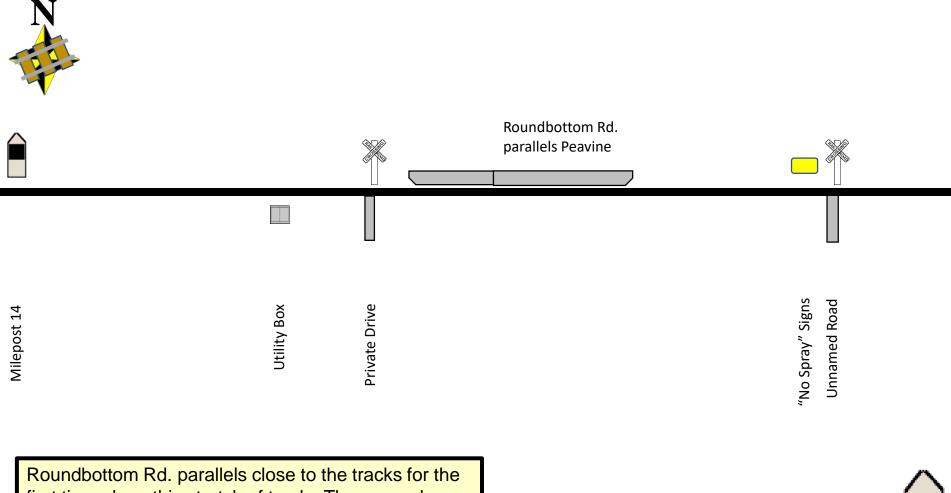






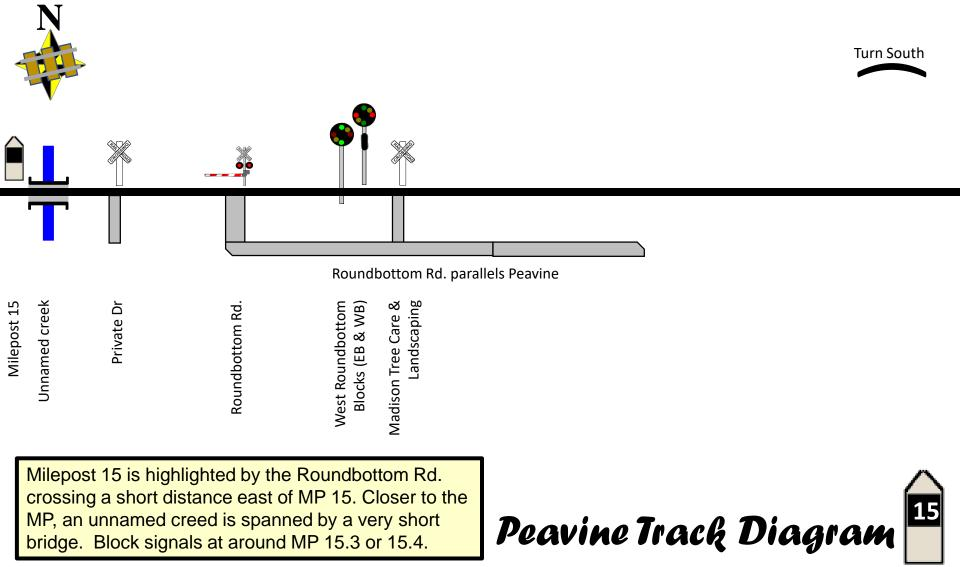


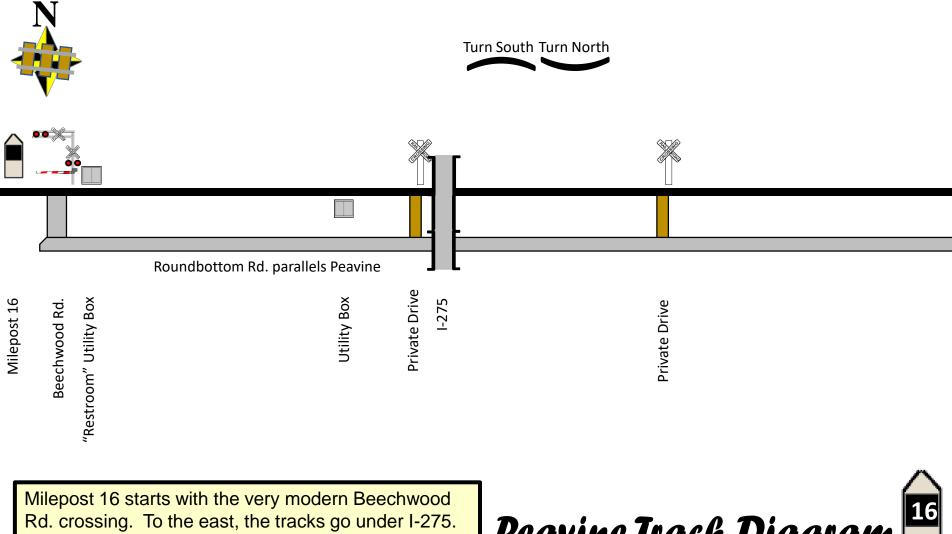


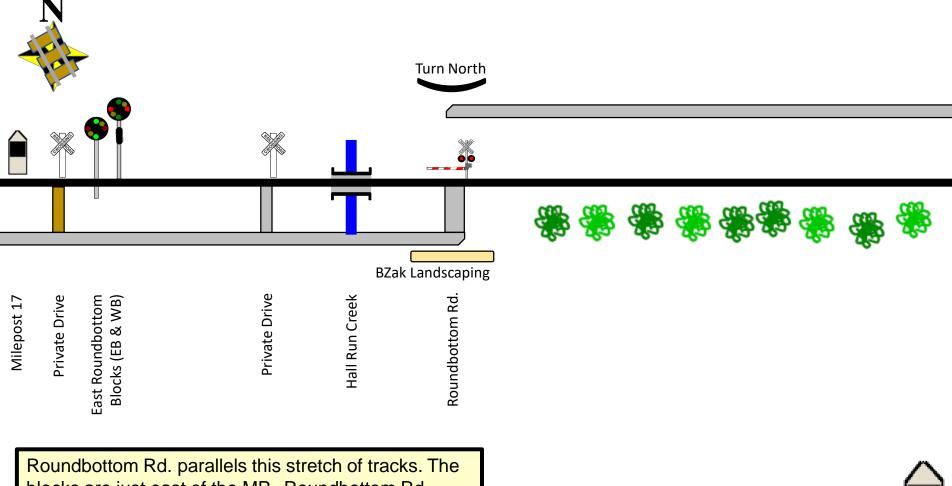


Roundbottom Rd. parallels close to the tracks for the first time along this stretch of track. There are also a couple of small crossings along this stretch too.



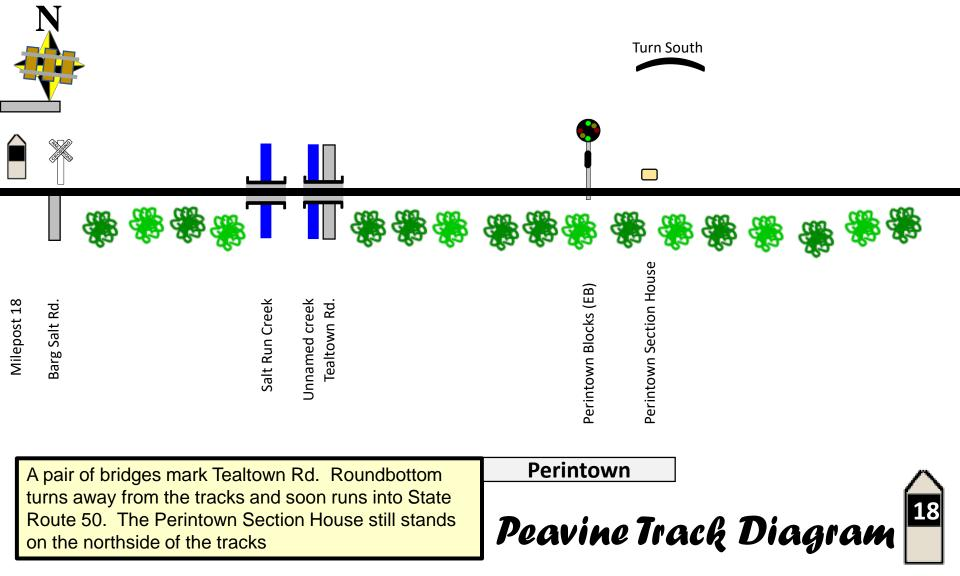






Roundbottom Rd. parallels this stretch of tracks. The blocks are just east of the MP. Roundbottom Rd. crosses the tracks for the final time along this stretch.









































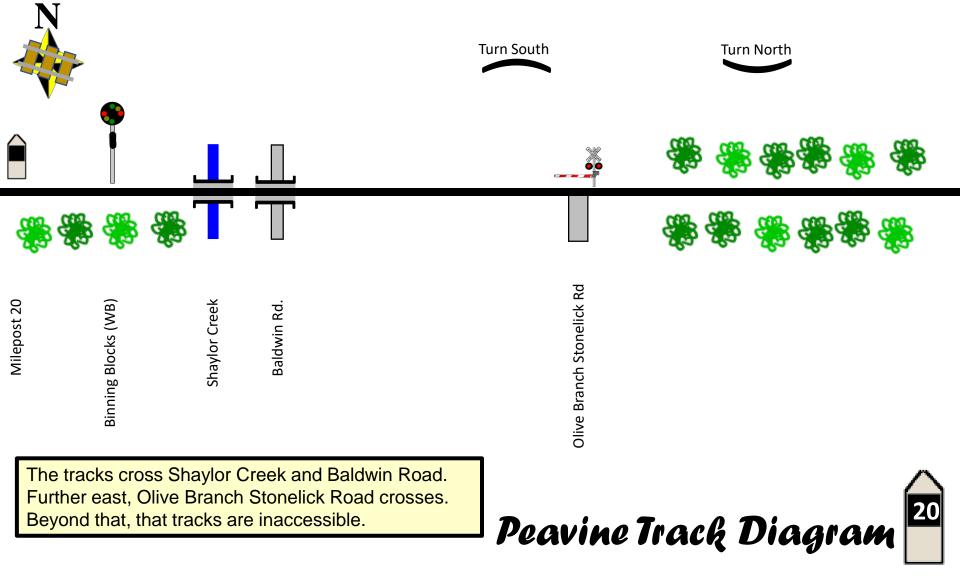






Binning Rd is hardly a road for chasing, but there is one short stretch that gets as close to the tracks as any road along the Peavine. The rest of the tracks are pretty inaccessible.





































































Stonelick Blocks (EB & WB)






















The only notable along this stretch of tracks are a set of blocks near milemarker 21.5.









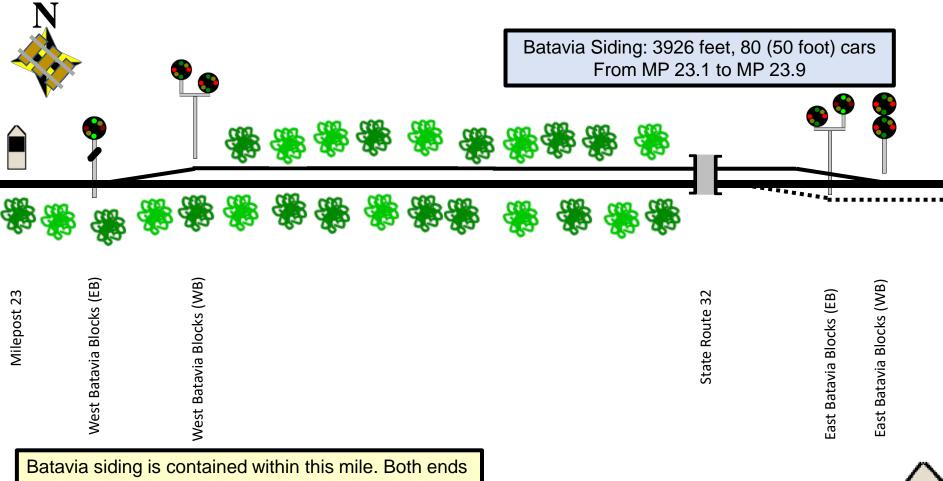


Roudebush Lane is the first sign of civilization in a few miles, and marks the entrance to Batavia. The rest of this stretch is heavily wooded.

### Peavine Track Diagram

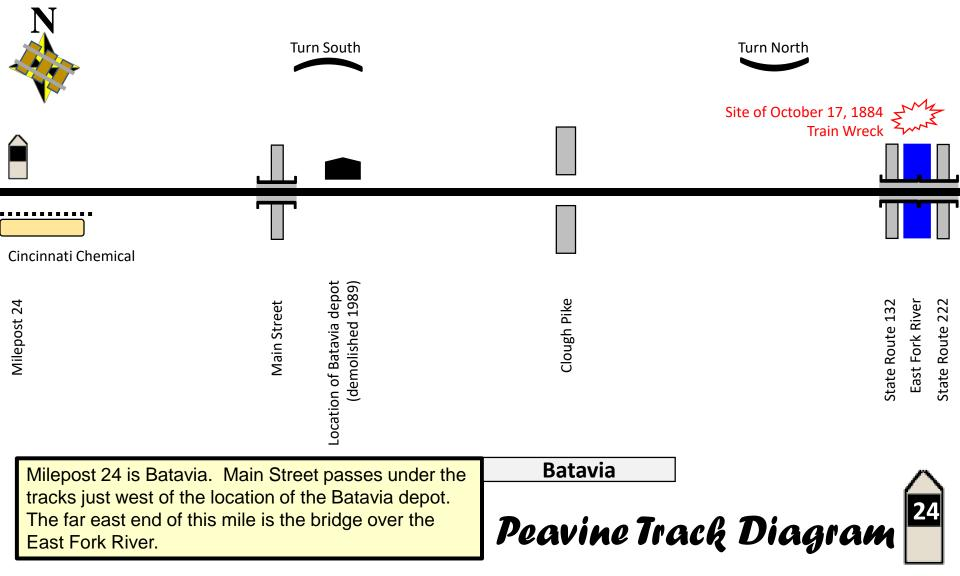
Roudebush Ln

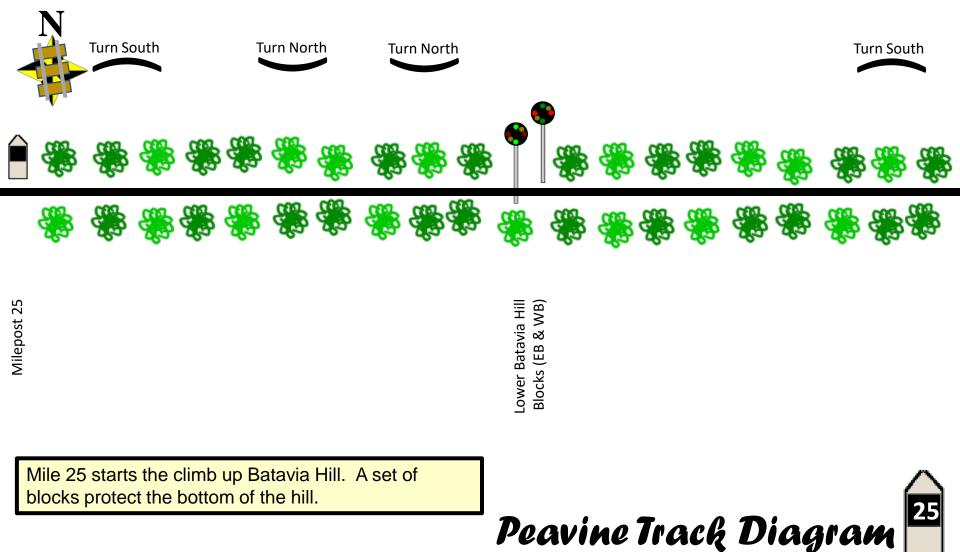


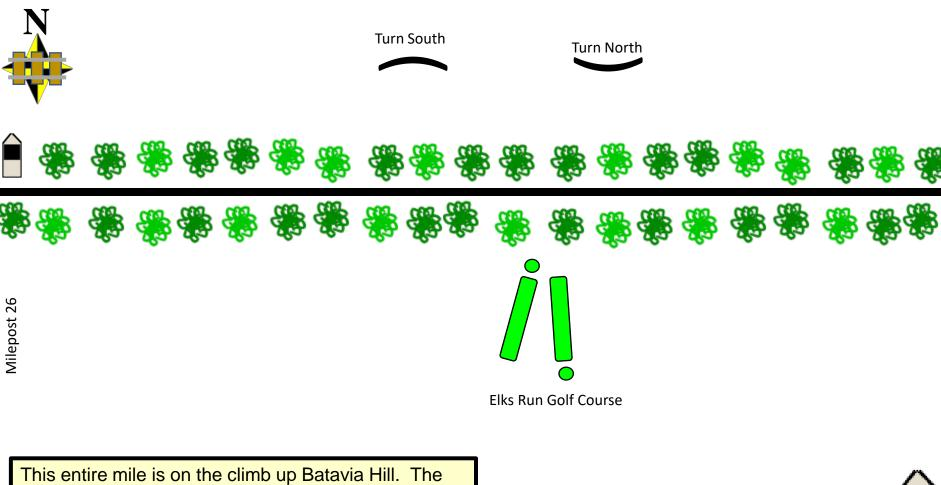


Batavia siding is contained within this mile. Both ends are guarded by blocks. State Route 32 passes over the tracks on the eastern end of the siding.









tracks run just north of Elks Run Golf Course along this stretch, though neither is visible from the other.























































































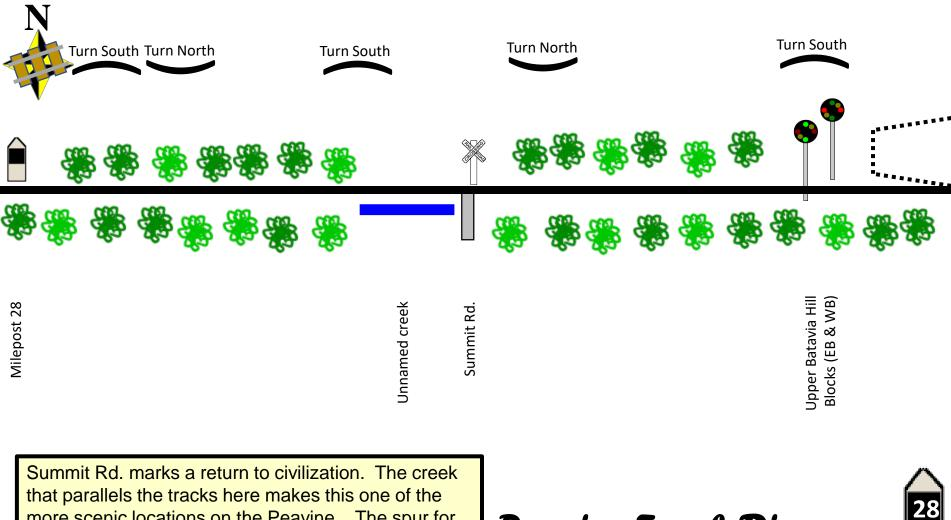




Middle Batavia Hill Blocks (EB & WB)

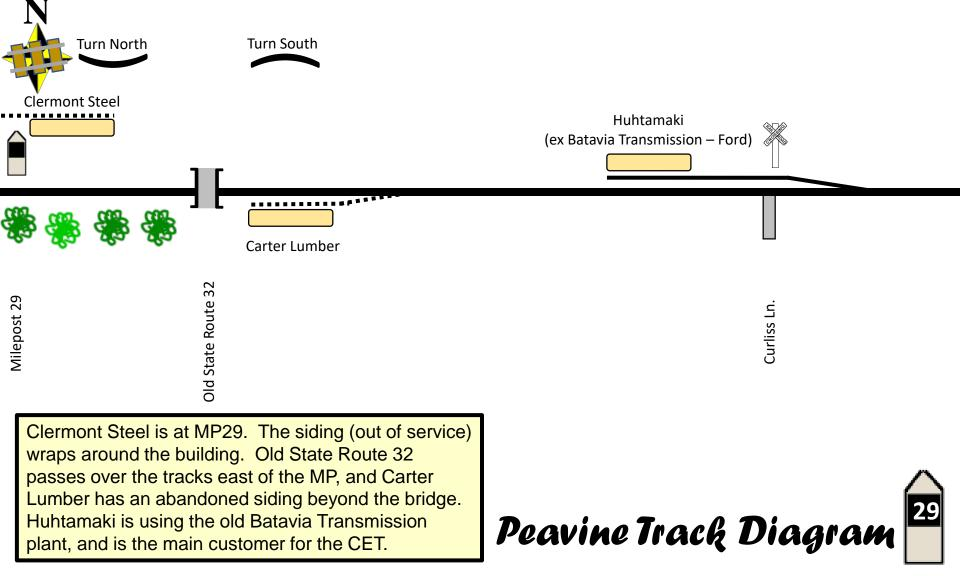
The tracks are completely isolated here. The only markers are the milepost and the Middle Batavia Hill blocks.

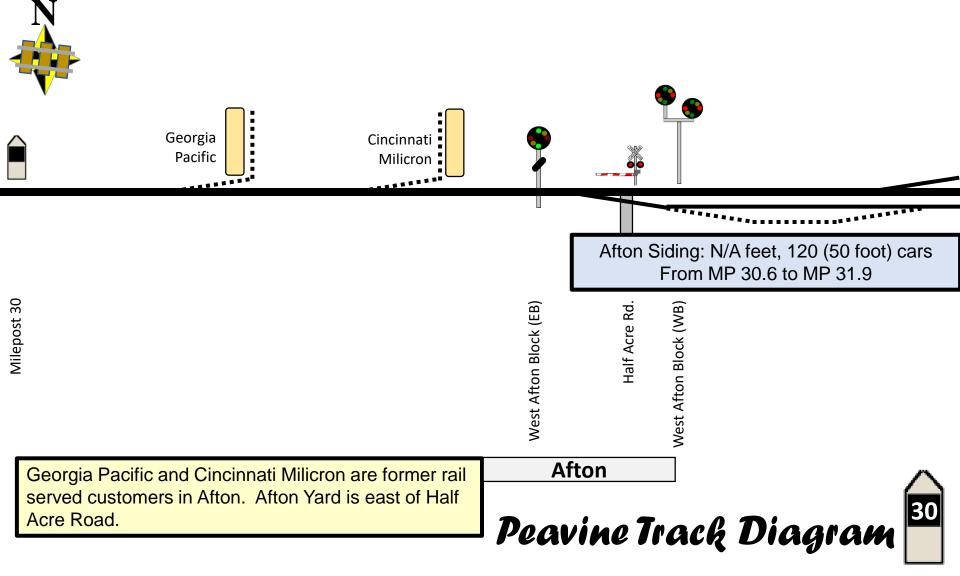


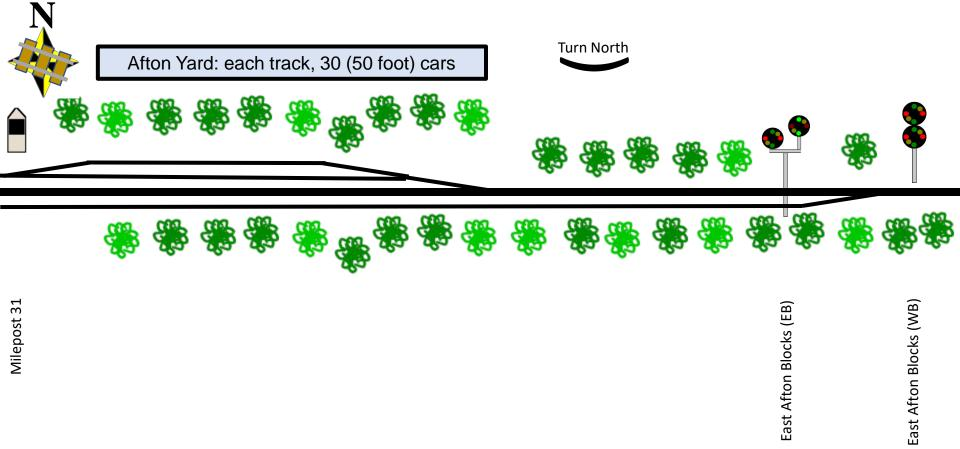


more scenic locations on the Peavine. The spur for Clermont Steel comes off the main here.










Afton Yard is just east of Half Acre Road, and once supported the Ford Transmission plant. The east end of the Afton siding is along this stretch too.

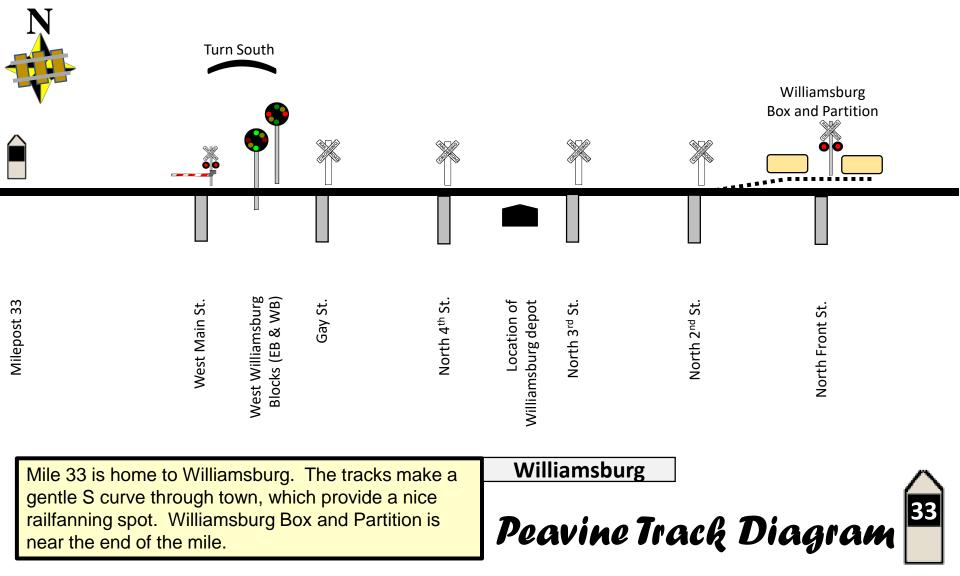


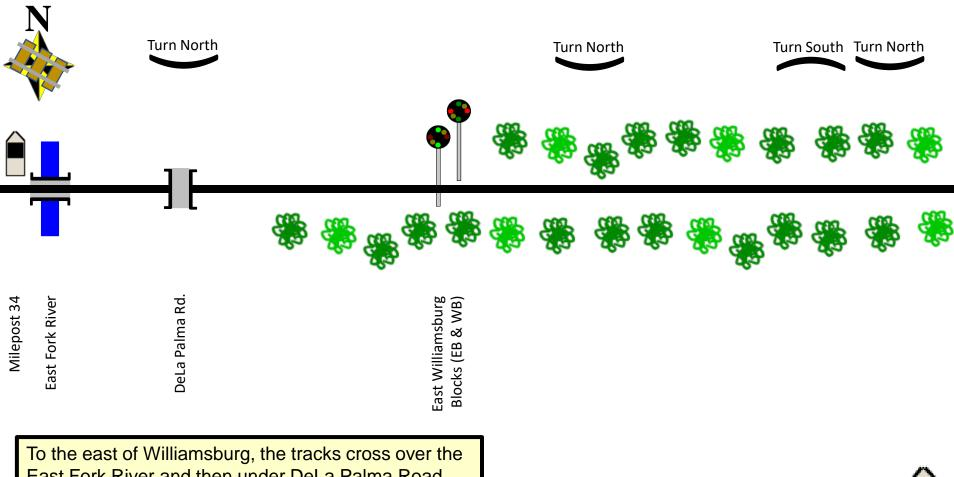




East of Afton, the tracks move away from the main roads. Tollgate Road near the end of mile 32 provide a crossing.







To the east of Williamsburg, the tracks cross over the East Fork River and then under DeLa Palma Road. The East Williamsburg blocks are further east.
























Hageman Rd.

Hageman Road crosses along mile 35. The track run through fields and are visible, but there is no direct or easy access.







The track run through fields and are visible, but there is no direct or easy access. The Eastwood blocks are along this mile.

Eastwood Blocks (EB & WB)







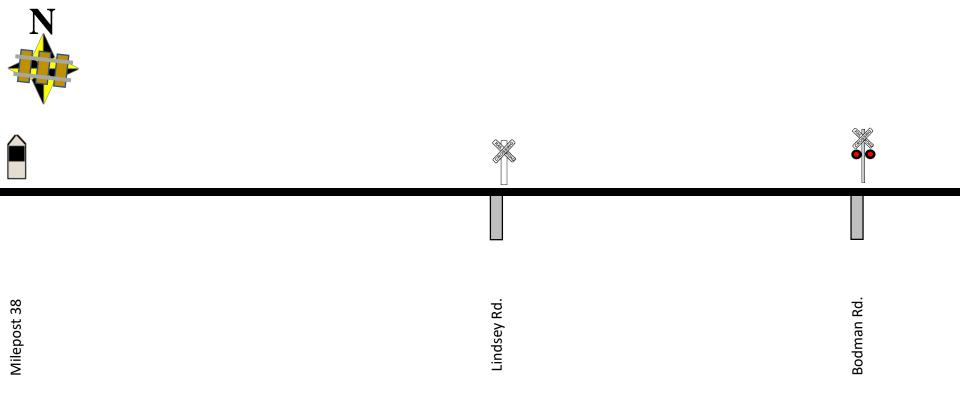


**Eastwood Spur** 

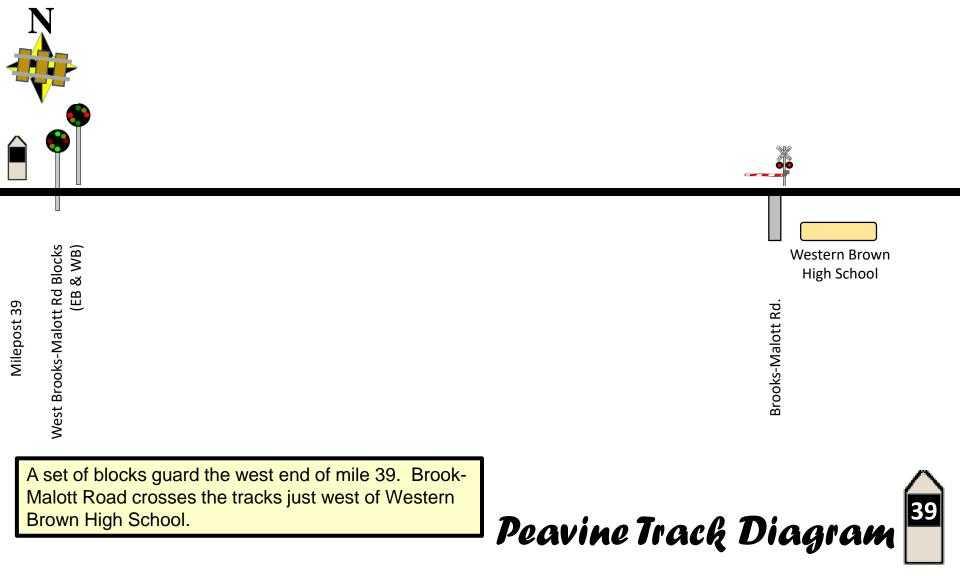
Milepost 37

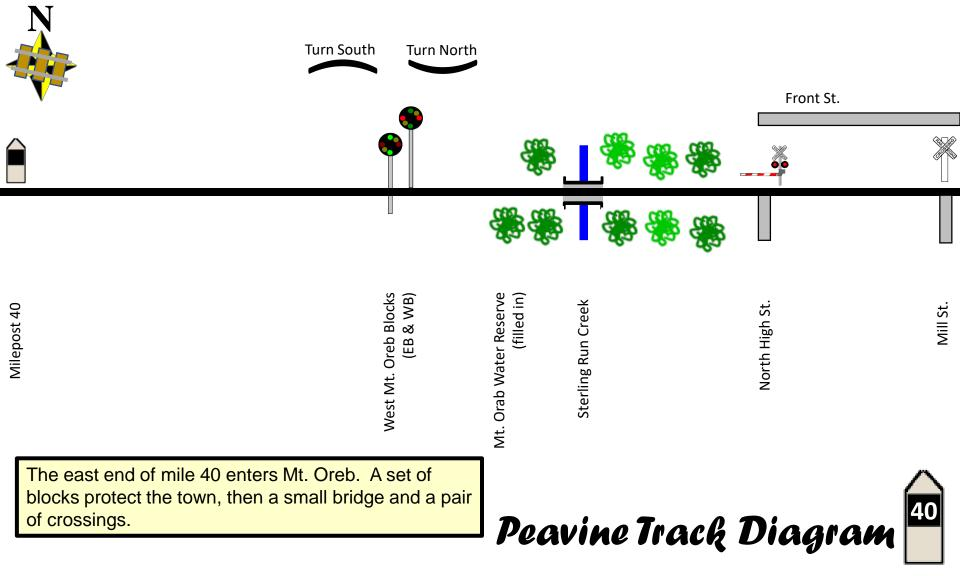
Eastwood Road crossing and the old Eastwood Spur are along mile 37.

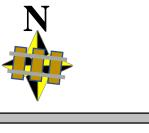




Lindsey Road and Bodman Road provide crossings along mile 38.













East Mt. Oreb Blocks

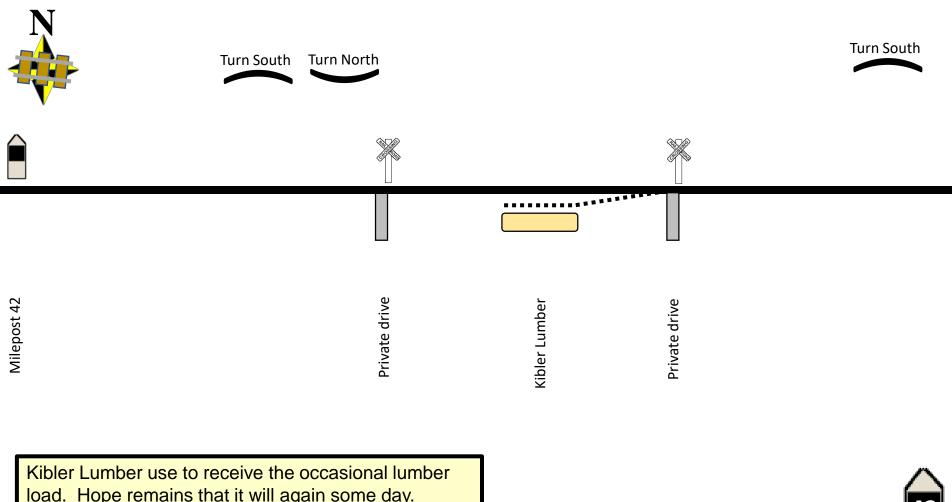
Trinity Industries (Trinity closed in 90s)

Milepost 41
Mt. Oreb depot

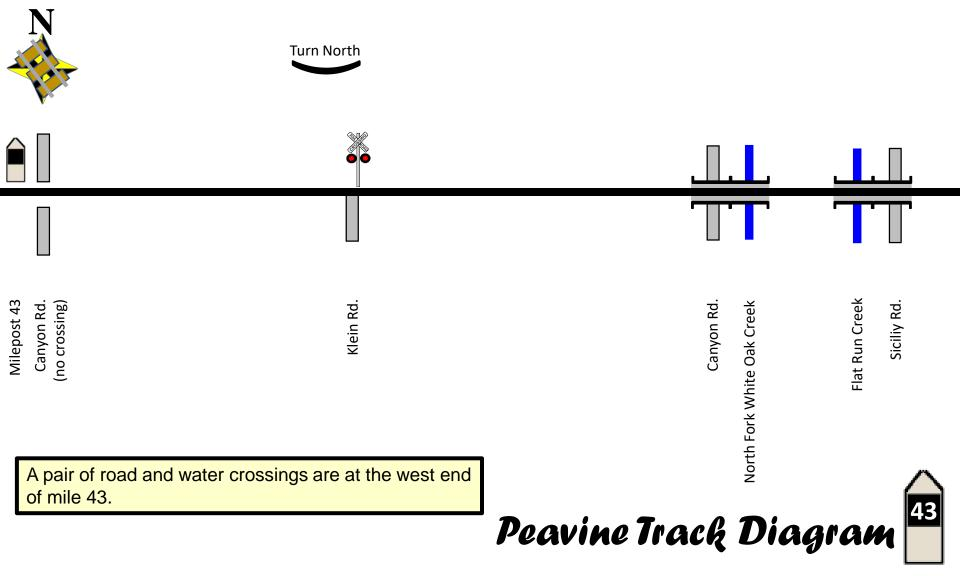
MP 41 is Mt. Oreb, specifically the refurbished Mt. Oreb depot. Trinity Industries was once a featured industry, is a little further east.

Mt. Oreb





load. Hope remains that it will again some day.































































































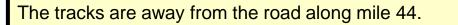






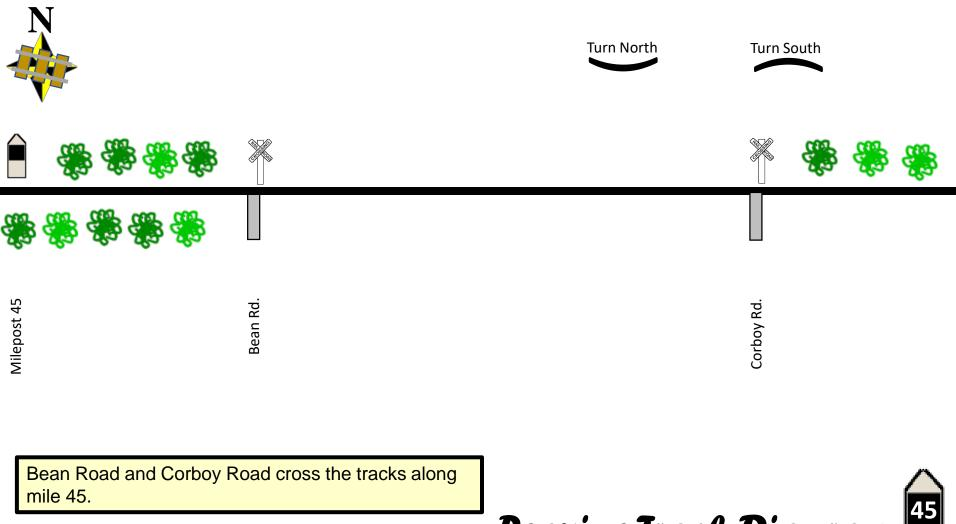


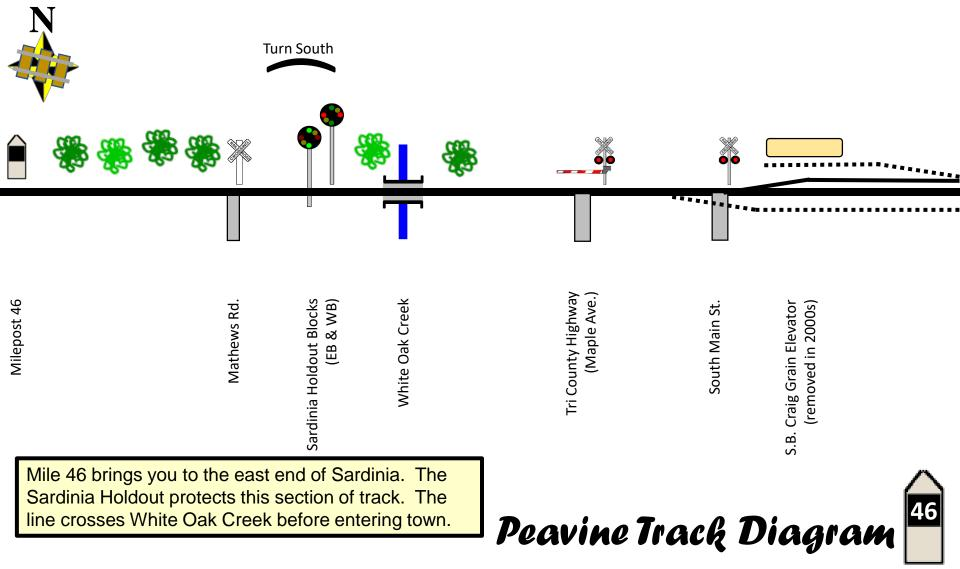


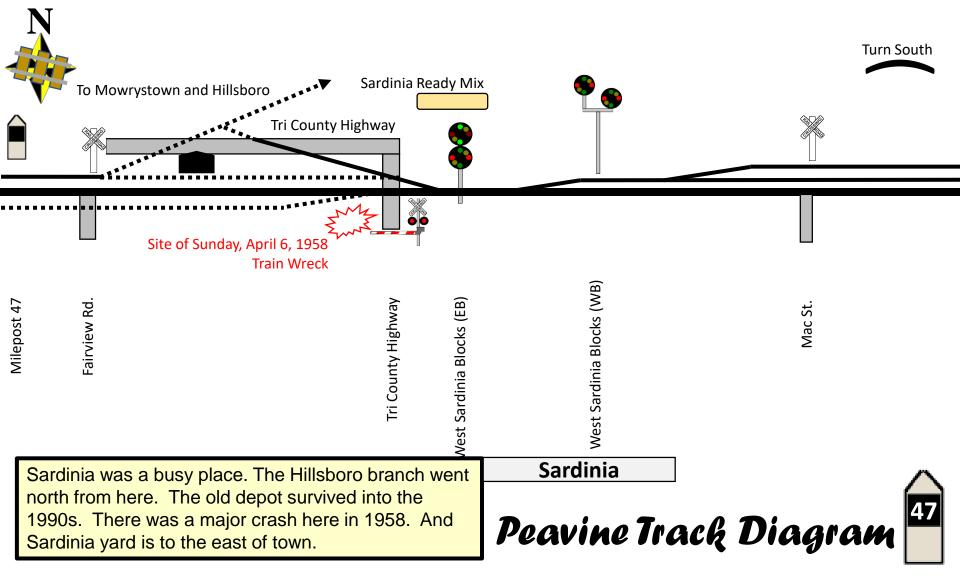


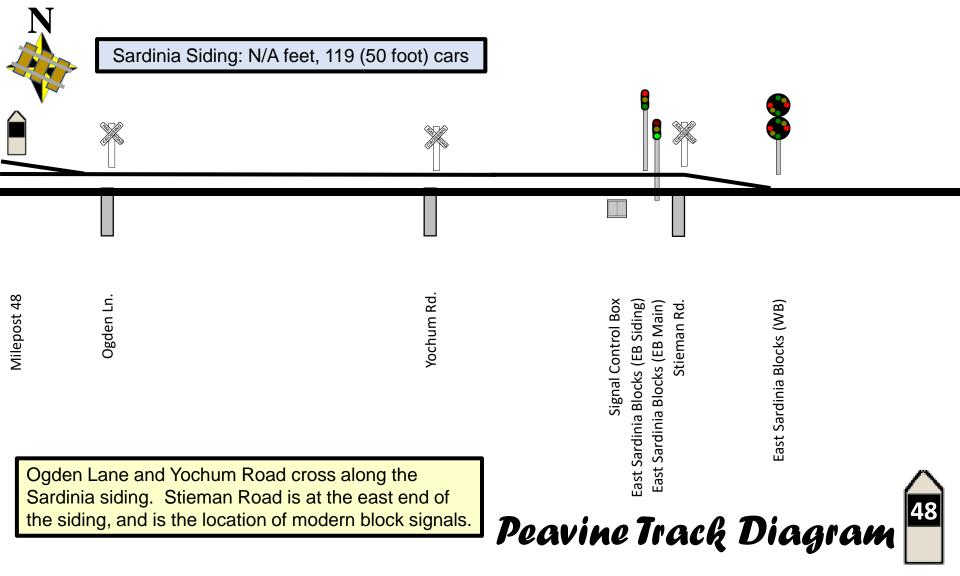








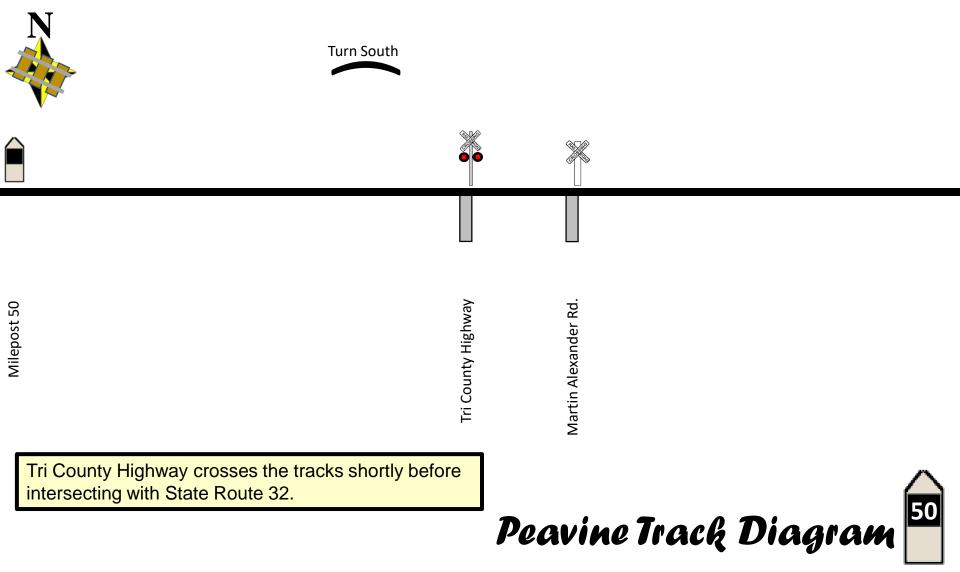




5 Points – Mowrystown Rd. 5 Points – Fincastle Rd.

Mile 49 has a pair of crossing right next to each other. 5 Points forms a star of five roads. Two of those arms cross the tracks just north of the intersection.























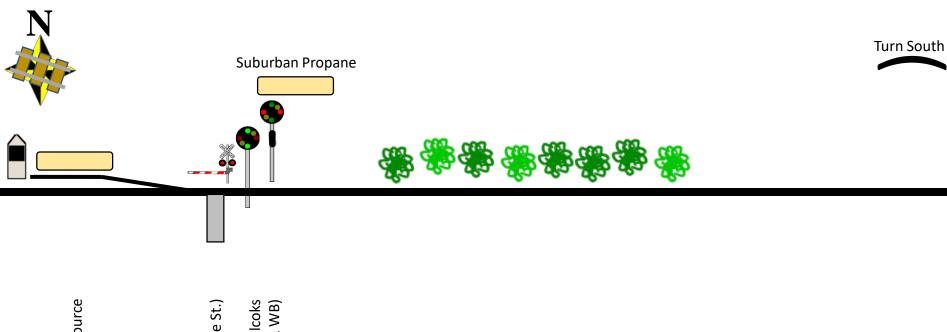


Milepost 51

mile 51.

An unnamed road provides the only access along





Builders First Source

Highway 62 (Pike St.)

Macon Blcoks
(EB & WB)

Macon is home to Builders First Source, which has a siding, and Suburban Propane. A pair of blocks are just east of the crossing.

Macon



























T-205 (Schweighart Rd.)





Milepost 53

The tracks cut through fields along this stretch, and are mostly tree lined. Schweighart Road crosses near the end of mile 53.




























John Woods Road is the only crossing along mile 54.





Milepost 55

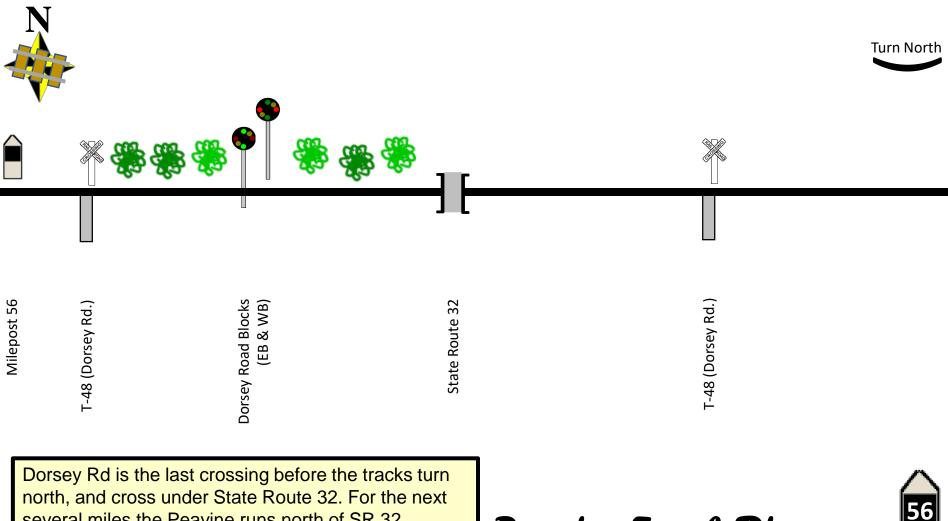




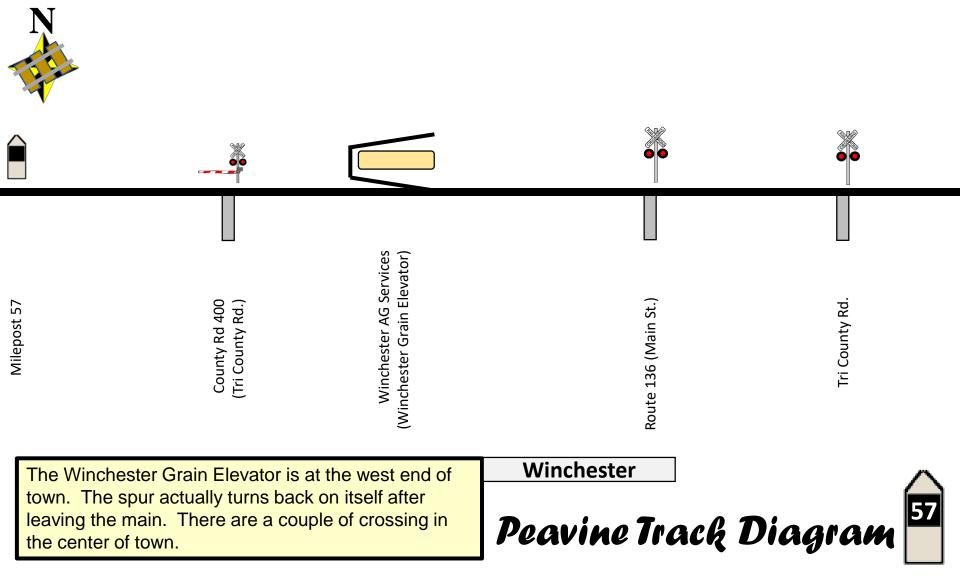
## ## ## ## ## ##


John Woods Rd.

Mile 55 is pretty isolated from any main roads.

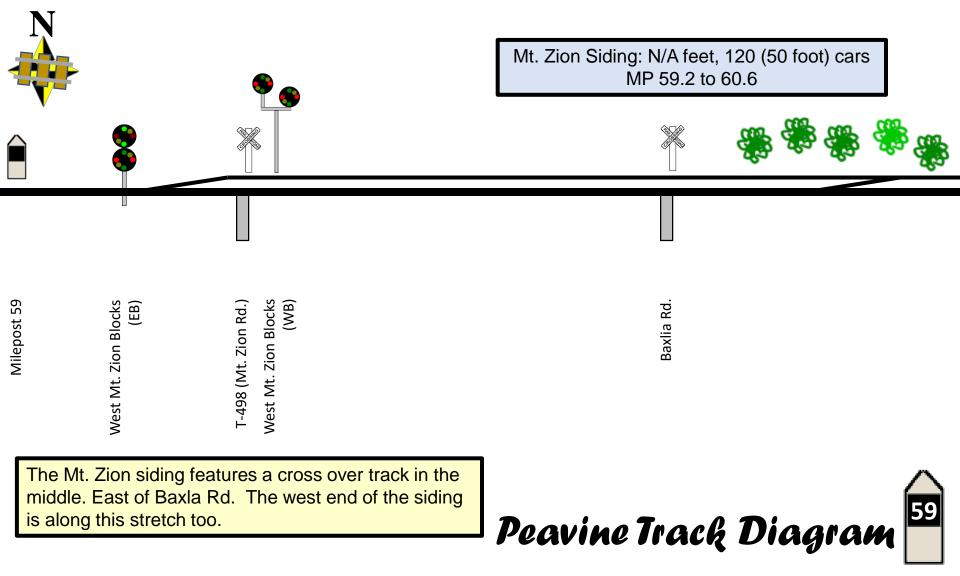


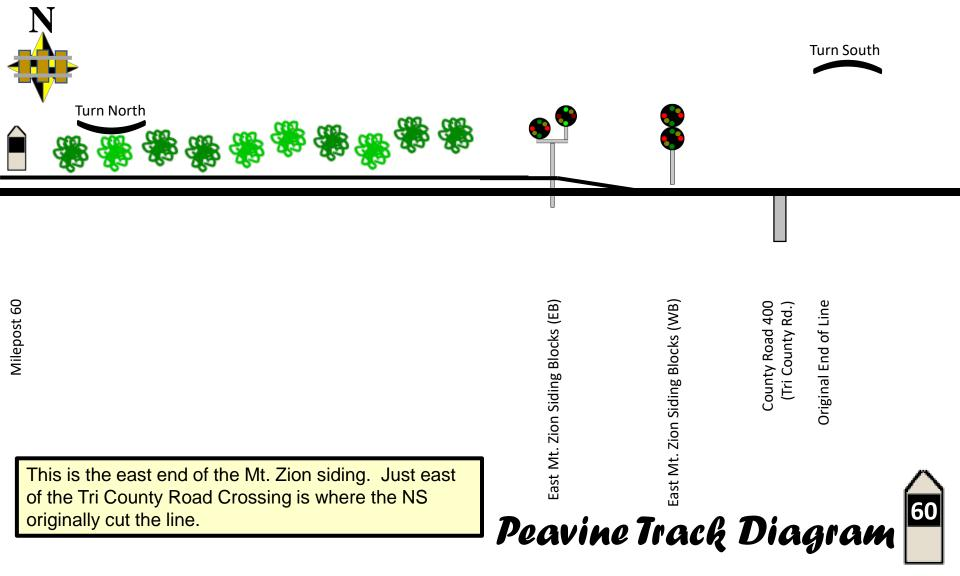
several miles the Peavine runs north of SR 32.

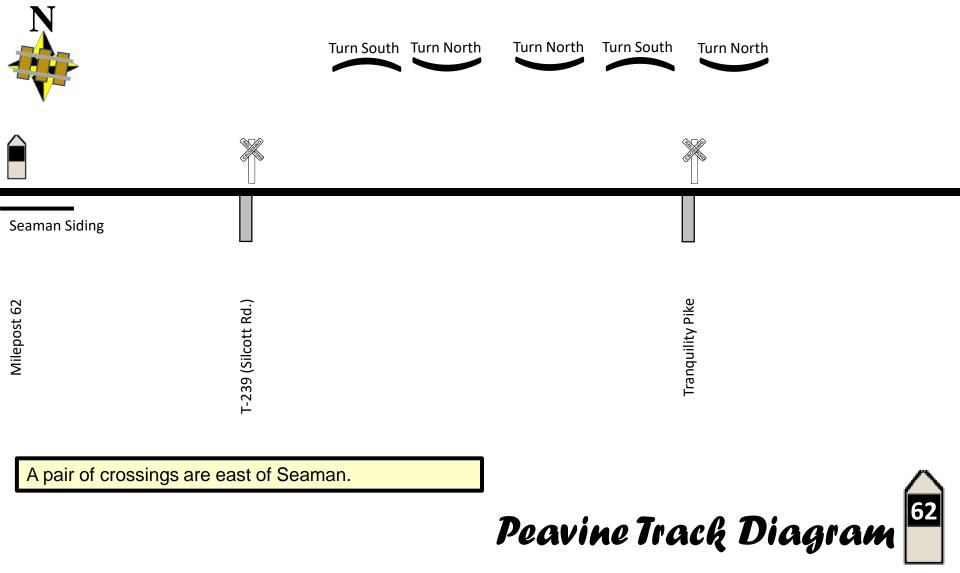


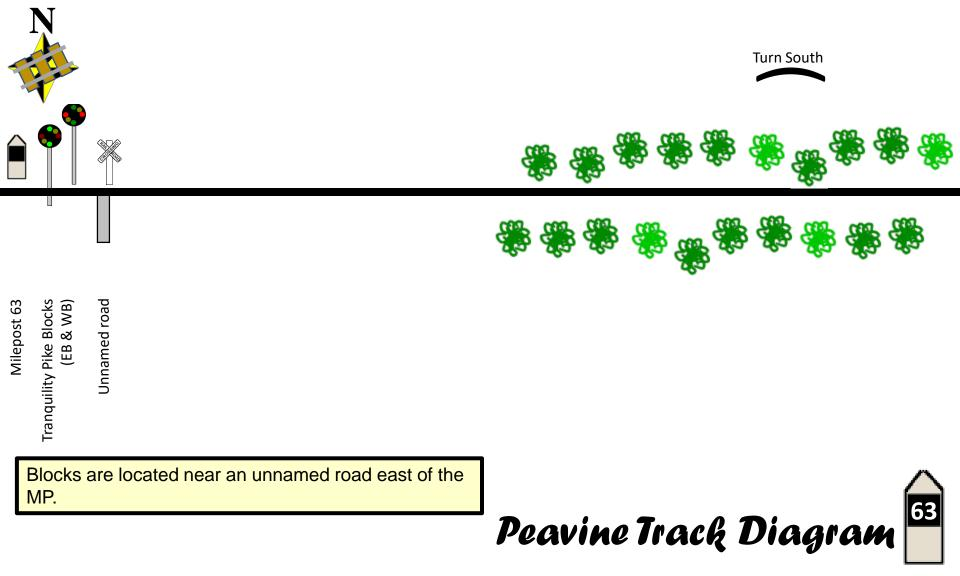


Peavine, and is located just east of the town.































































































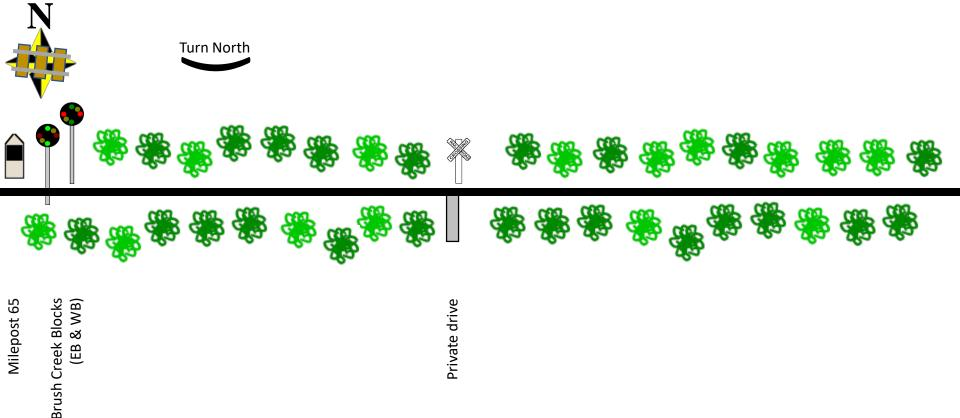






Tracks are deep in the woods and inaccessible here. West of Lawshe, the tracks cross the Ohio Brush Creek, and there is a set of blocks.





The tracks are deep in the woods along this stretch of tracks. The Brush Creek Blocks are near the mile marker.



















































































Private Dr.

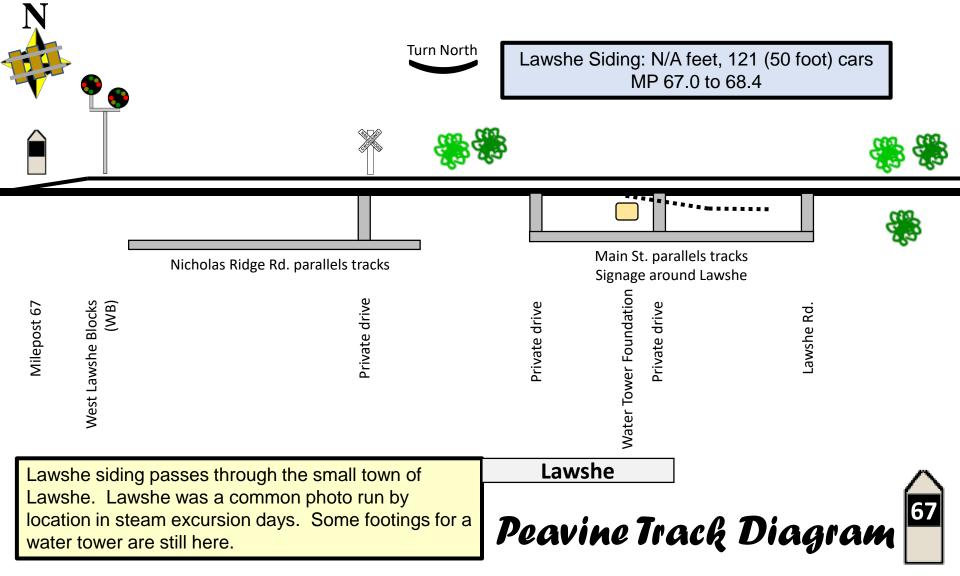
George's Creek

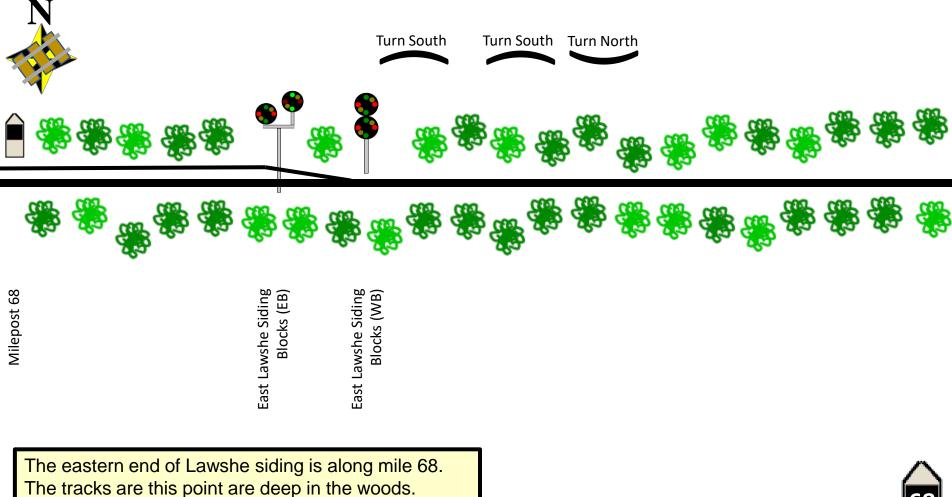
Nicholas Ridge Rd.





The tracks are pretty inaccessible along this stretch of track. A small private drive crosses the tracks near a farm. Nicholas Road crosses under a water/road bridge.








me) for a near by creek.

Milepost 69





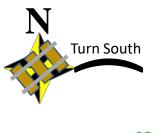
Ohio Brush Creek

The bridge over the Ohio Brush Creek is deep in the woods and hard to get to. The blocks are named (by

#### Peavine Track Diagram



Shimer Run Blocks (EB & WB)













































































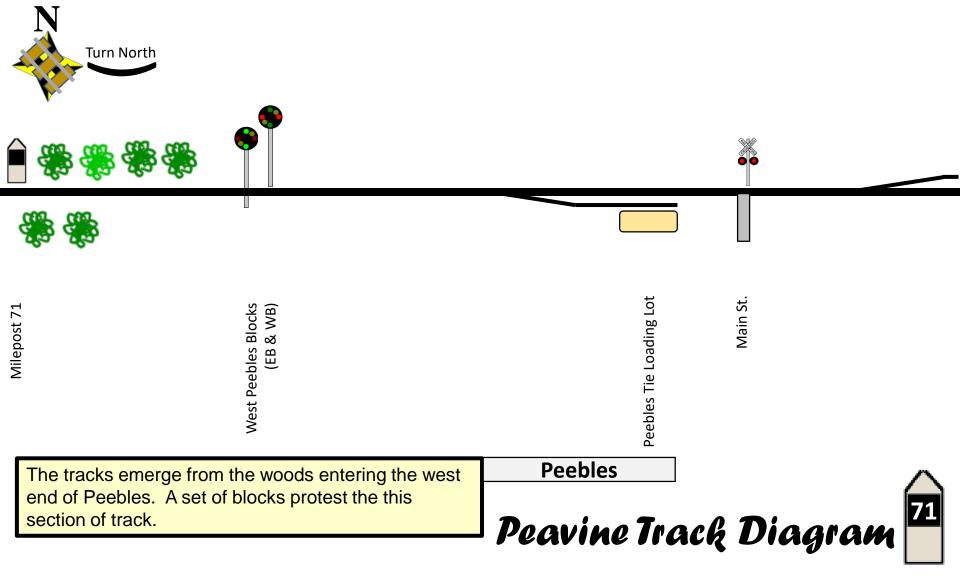


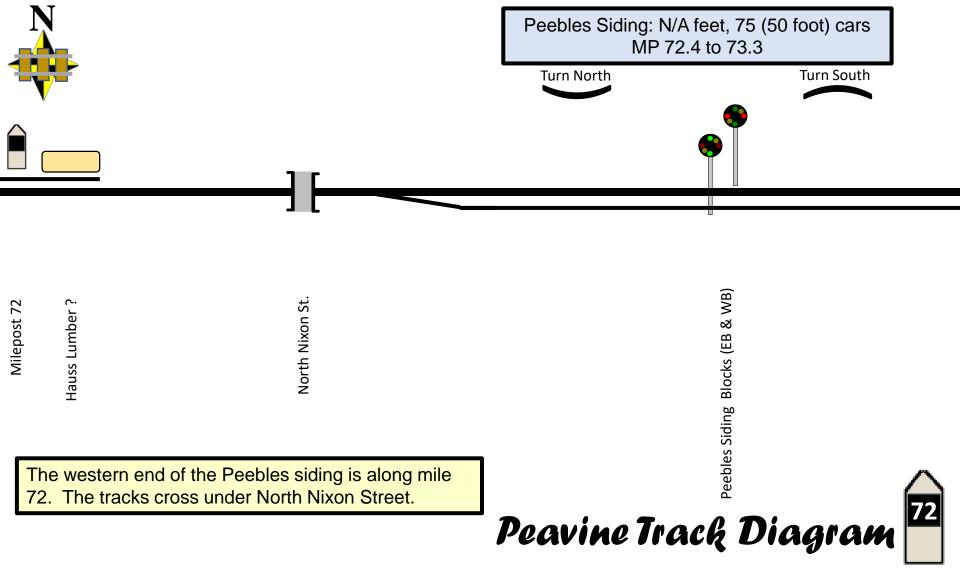




The tracks are deep in the woods and inaccessible along mile 70.











Milepost 73



















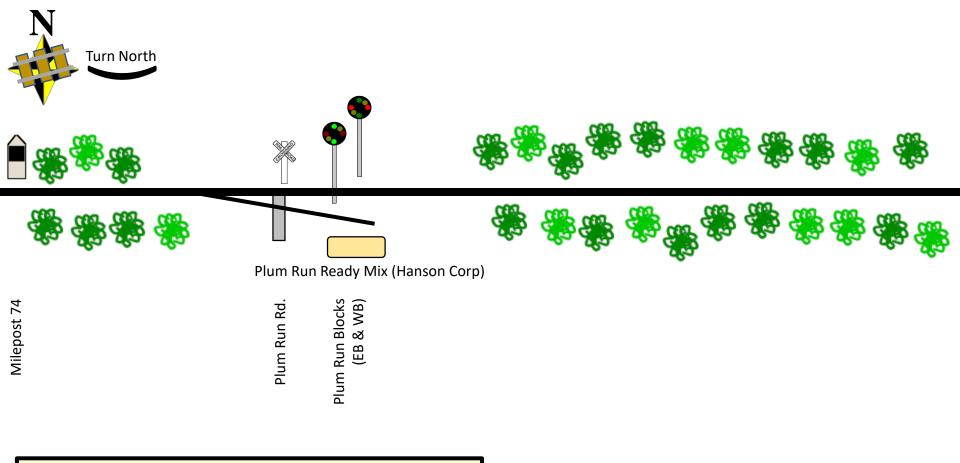




State Route

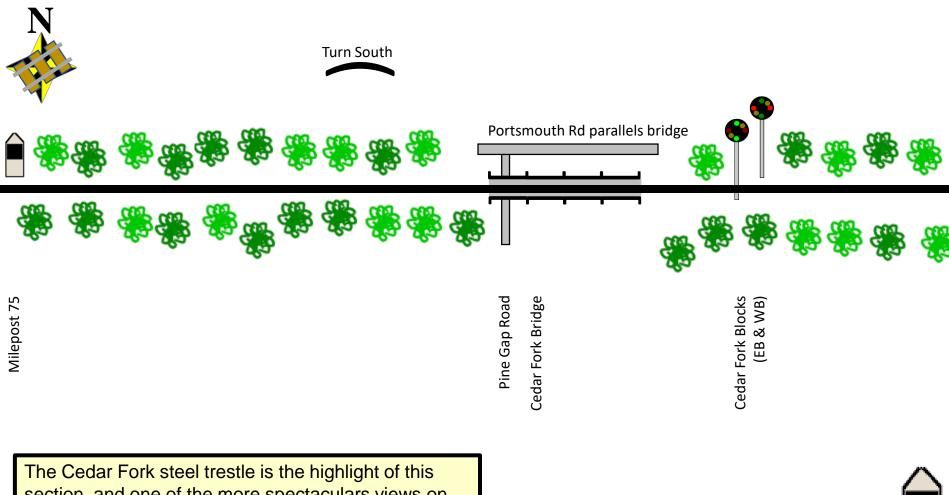
The east end of the Peebles siding is just west of the State Route 32 bridge at the eastern end of this section.





Hanson Corporation's Plum Run Ready Mix is accessible in this section of the Peavine.






The Cedar Fork steel trestle is the highlight of this section, and one of the more spectaculars views on the Peavine.





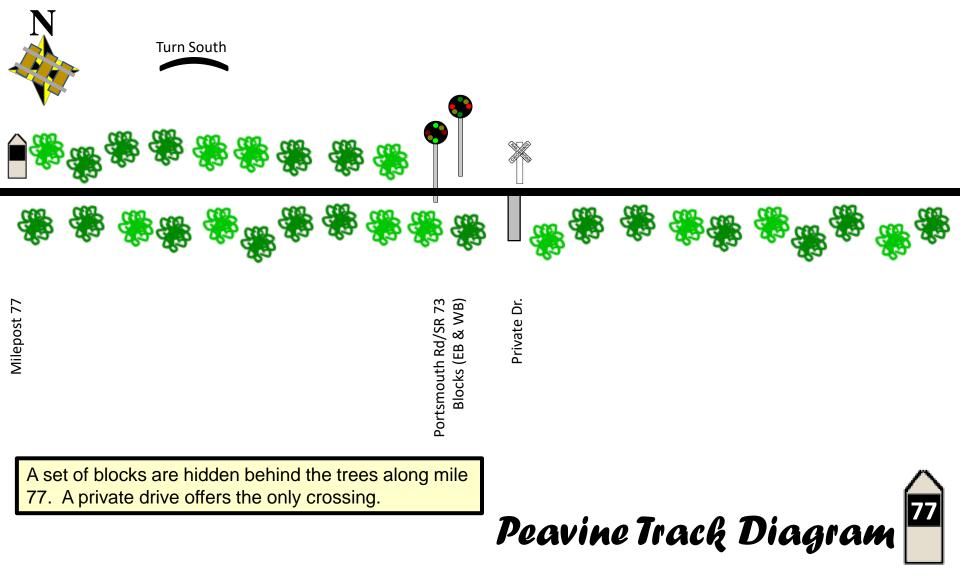




Milepost 76

Portsmouth Rd. runs into Route 73 near this stretch. The tracks are close to the road, but visually blocked by trees.

































End of the Line













Jaybird Rd. Blocks (EB)



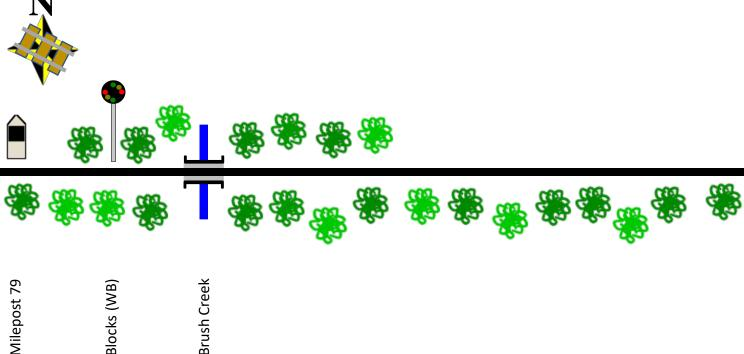




Jaybird Rd.

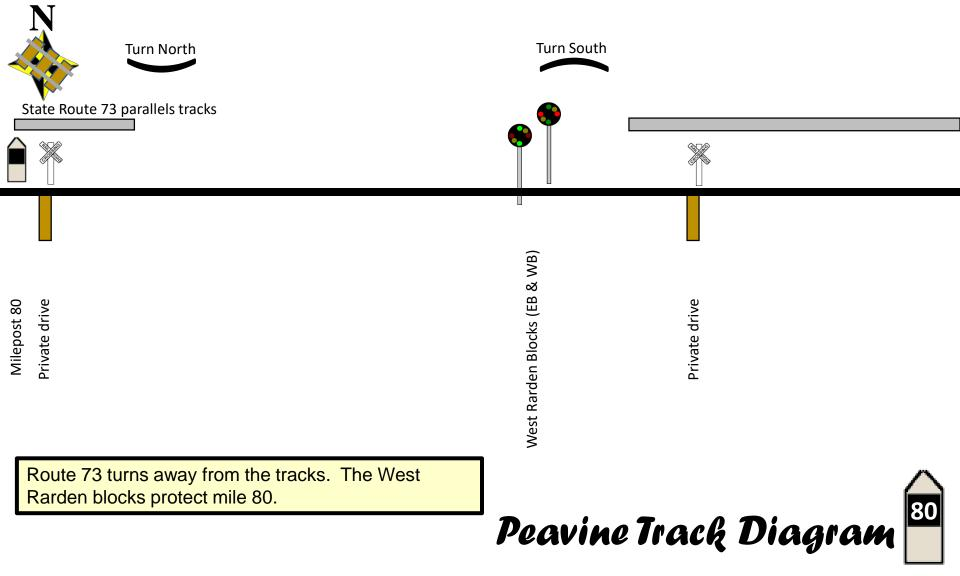
Jaybird Rd is the main crossing in this section of track. The Jaybird Eastbound block is to the east of the crossing.





Jaybird Rd. Blocks (WB)

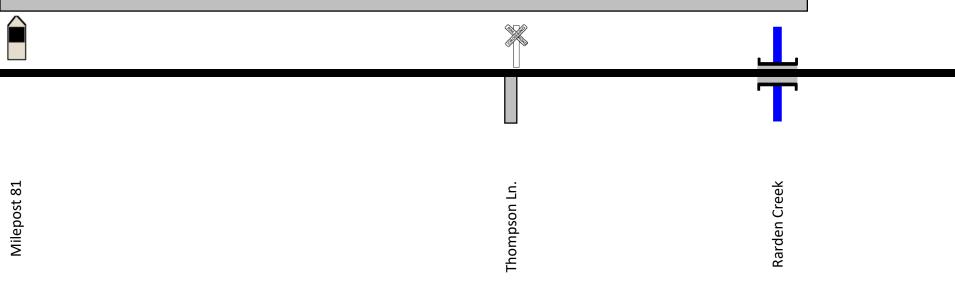
The tracks are largely inaccessible along this stretch. There is a bridge over Scioto Brush Creek and the westbound Jaybird Block.





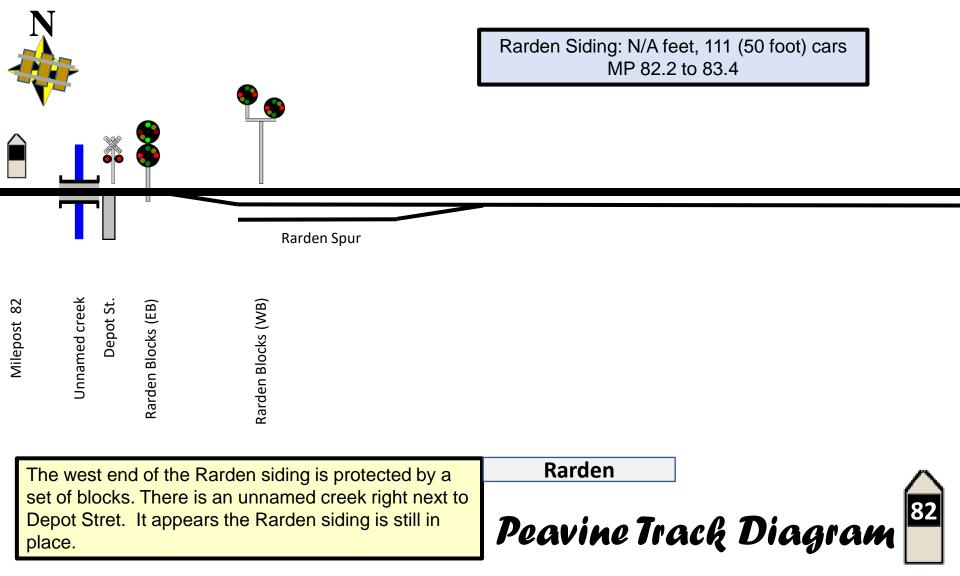
Turn North

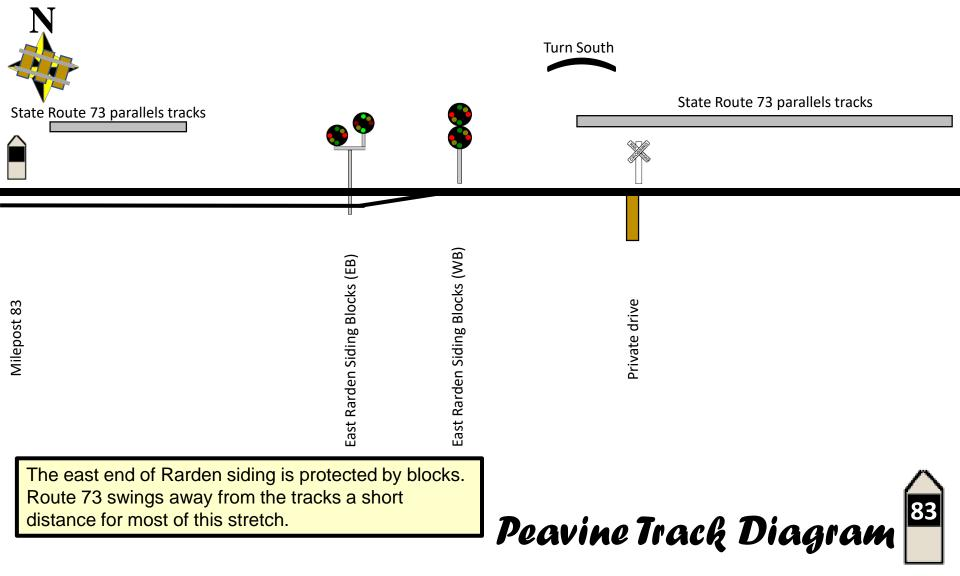
State Route 73 parallels tracks



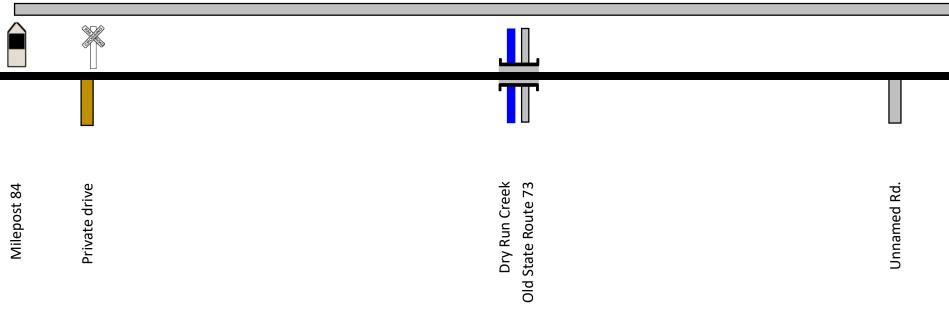
Route 73 parallels the tracks west of Rarden. The tracks cross Raraden Creek. Thompson Lane provide a crossing as well.





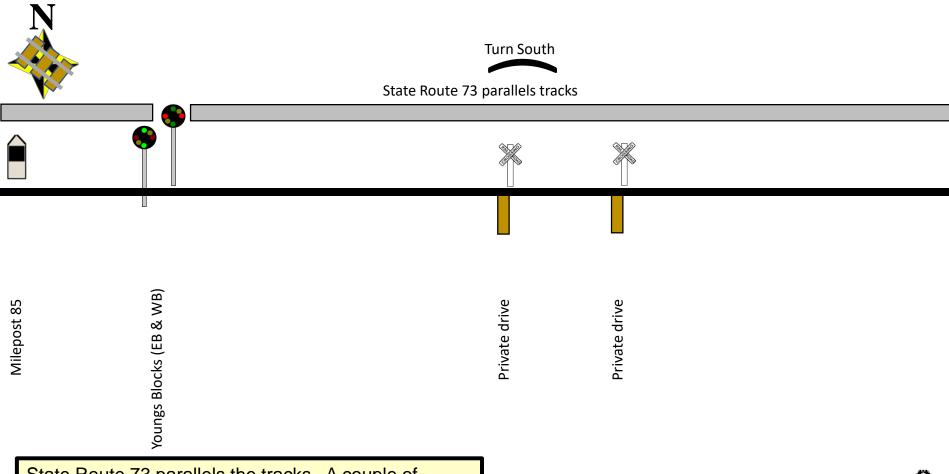






State Route 73 parallels the tracks. There are a couple of small crossings, and a water/road bridge along this stretch.





State Route 73 parallels the tracks. A couple of private drives cross the tracks. The Youngs blocks are along this stretch too.









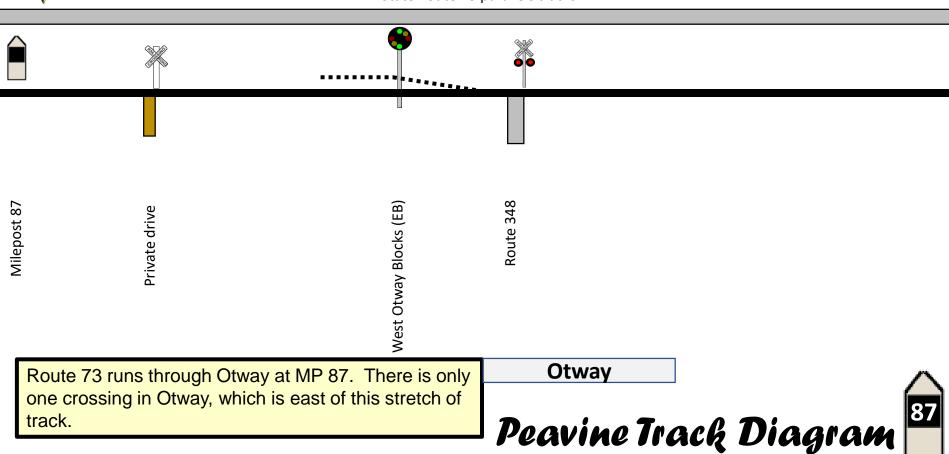
Milepost 86

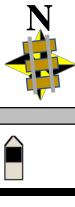
Route 73 continues to parallel.











Private drive East Otway Blocks (WB) Milepost 88 State Route 73 parallels the tracks along mile 88. A small private drive offers the only crossing.







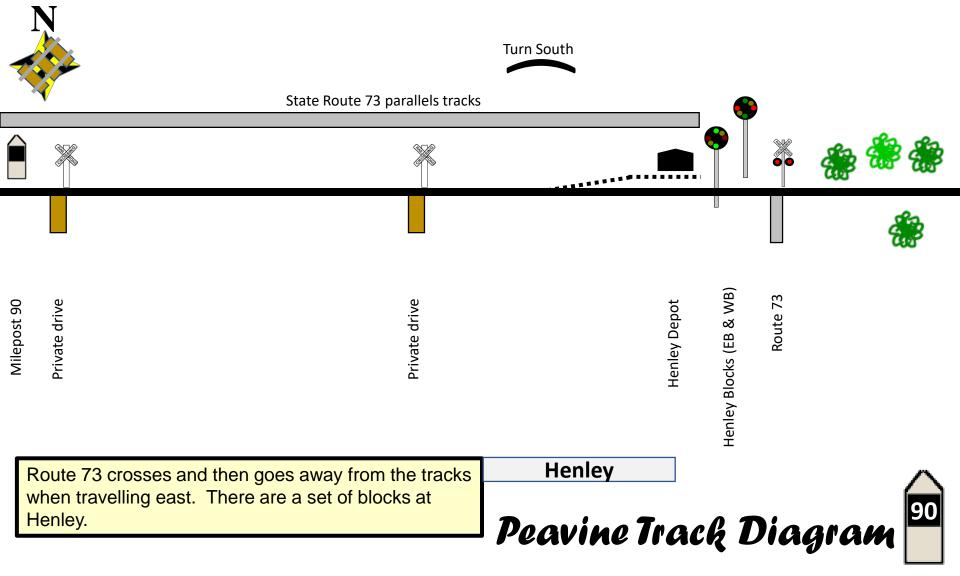


Milt Jones Rd.

Milt Jones Rd.

Route 73 continues to parallel the tracks. A short loop of road (Milt Jones Rd) leaves 73 and returns a short distance later at a sharp turn to the north.



















































































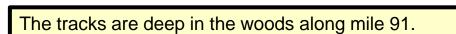


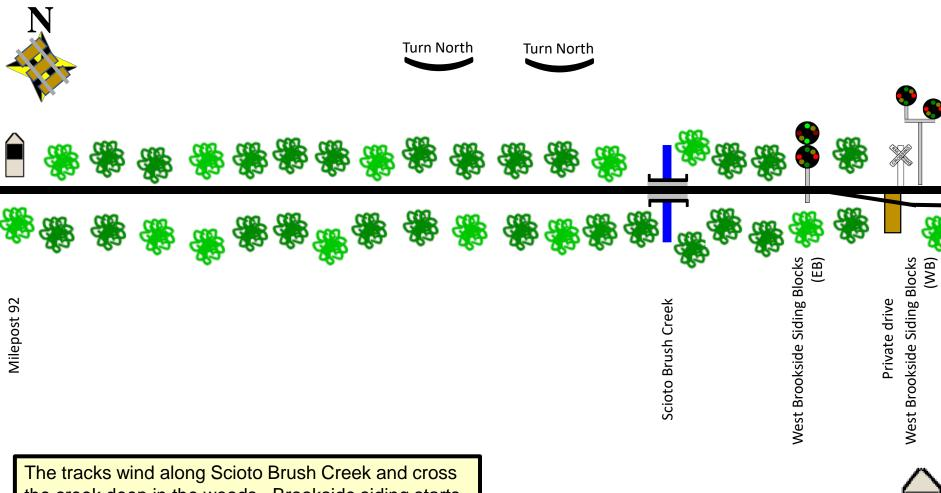




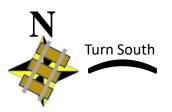








The tracks wind along Scioto Brush Creek and cross the creek deep in the woods. Brookside siding starts to the east.



Brookside Siding: N/A feet, 122 (50 foot) cars From MP 92.9 to MP 94.2





Brookside siding runs the length of mile 93. Deep in the woods, it is largely inaccessible.

















































































East Brookside Siding

East Brookside Siding

Blocks (WB)

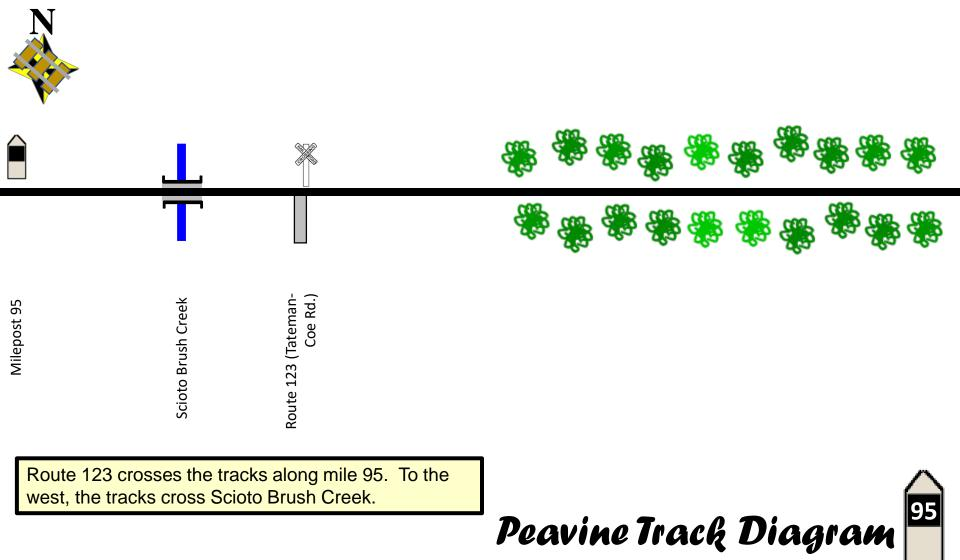
Location of only tunnel on the Peavine (daylighted)

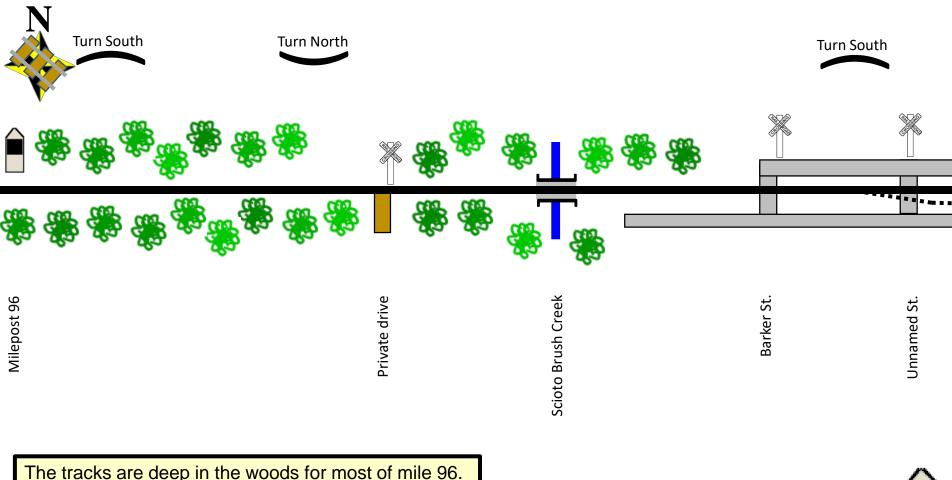
Route 48 (Arion Rd.)

Route 48 crosses at Arion. To the west is the location of the only tunnel on the Peavine. The western end of this section is the east end of Brookside Siding.

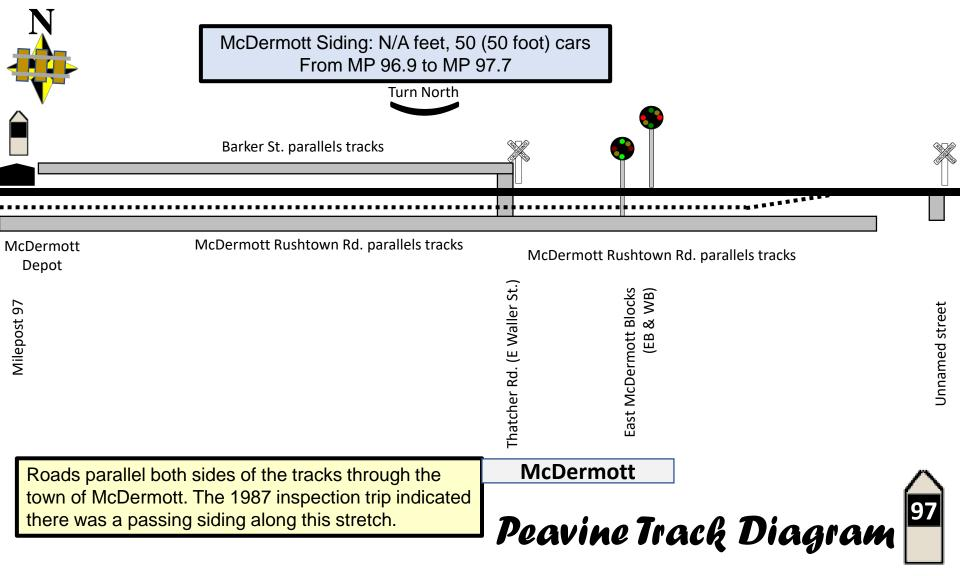
**Arion** 









The tracks are deep in the woods for most of mile 96. The tracks emerge into McDermott.

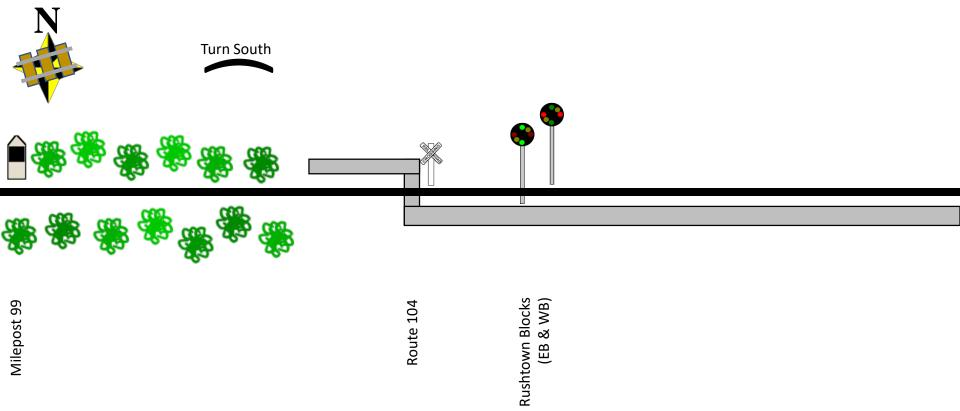








Taylorton Road crosses the tracks along mile 98. To the east the tracks disappear into the woods.



Rushtown blocks are just east of the State Route 104 crossing. East of here the tracks are deep in the woods.

Rushtown



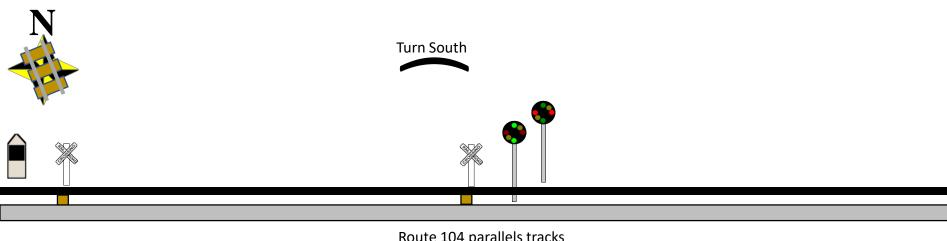




Route 104 parallels tracks

Route. 104 parallels the tracks.





Route 104 parallels tracks

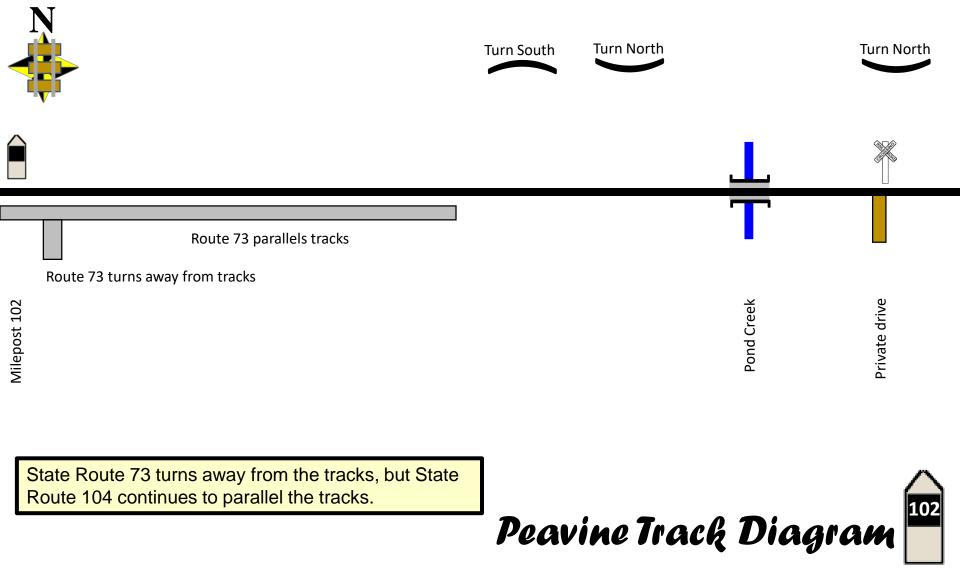
MP 101.5 Blocks Private drive

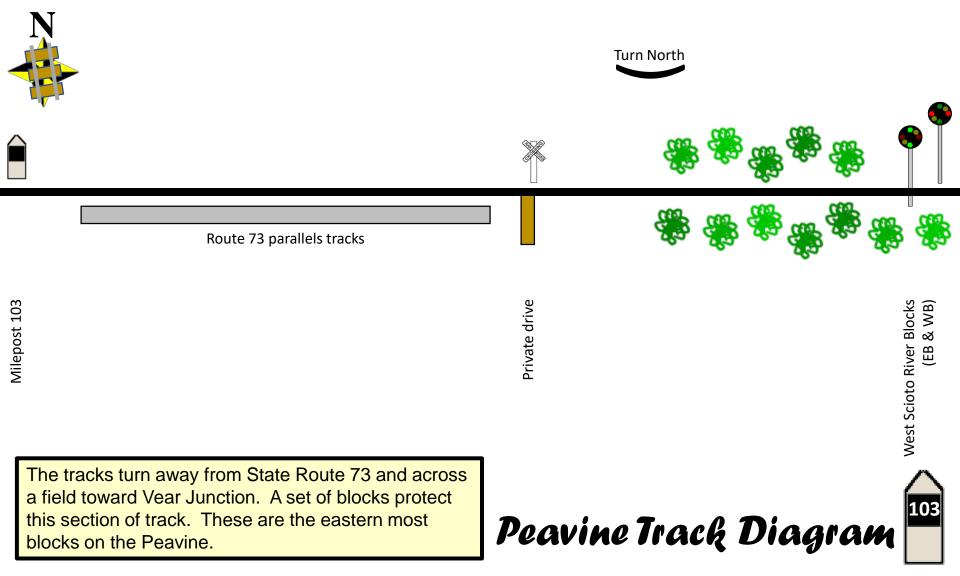
Route 104 parallels the tracks along this section of track. There are a couple of private drives along the way.

Private drive

Milepost 101

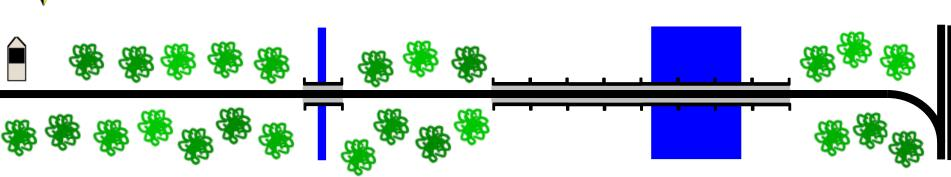






Milepost 104





The Peavine ends a Vera Junction. Just west is the Scioto River bridge. The line joins with the Columbus Division at Vera, and travels the short distance south to Portsmouth Yard.

# Peavine Track Diagram

Scioto River

Vera Junction

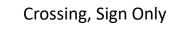
#### Peavine Track Diagram – Joon Legend

Main Line Siding Abandoned or **Removed Siding** Paved Road Dirt or Gravel Road Water Bridge, tracks crossing over

Bridge, tracks passing under

Trees near tracks Tracks not accessible

Approximate Depot Location



Crossing, Lights

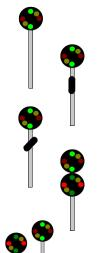
Crossing, Lights and Gate

Crossing, Overhead Lights And Gate

Mile Marker

Any type of RR Utility

Approximate direction of tracks at mile marker



Block, single signal

Block, single signal with vertical directional signal Block, single signal with angled directional signal Block, two signals

Block, two masts

Block, modern 3 light

Block, modern round

Curve to the south (EB right, WB left) Curve to the north

(EB left, WB right)

**Turn South** Turn North